

Kirsten.a@allstatepermit.com


GEOPHYSICAL EXPLORATION SUNDRY NOTICE - FORM GE 4

INDUSTRIAL COMMISSION OF NORTH DAKOTA OIL AND GAS DIVISION 600 EAST BOULEVARD DEPT 405 BISMARCK, ND 58505-0840 SFN 51458 (03-2011)

PERMIT #_

970203

Project Name	Control of the second of the s								
Quatro 3D	' Zagge								
County Mckenzie, McLean, Dunn & Mountrail				-Chiange					
Supplemental Information									
The Quatro 3D project has been cance	elled.								
Company			Telephone Number (651) 895-0002						
					T	E USE ONLY			
Address 10300 Town Park Drive					Received	Approved			
City		State	Zip Code		Date				
Houston Signature Printed Name		TX	77072	\dashv	Ву				
Kirsten Anderso					 				
Title Permit Manager	Date May 31, 2011				Title				
Email Address				l					



Lynn D. Helms - Director

Bruce E. Hicks - Assistant Director

Department of Mineral Resources

Lynn D. Helms - Director

North Dakota Industrial Commission

www.oilgas.nd.gov

March 1, 2011

KIRSTEN ANDERSON PERMIT AGENT CGG VERITAS LAND (U.S.) INC. 1300 TOWN PARK DRIVE HOUSTON, TX 77072

RE:

QUATRO 3-D

Geophysical Exploration Permit #97-203
DUNN, MCKENZIE, MCLEAN & MOUNTRAIL COUNTIES

Dear MS. ANDERSON:

Please be advised that we are in receipt of your Geophysical Exploration permit application and it is conditionally approved; effective for one year from MARCH 1, 2011. Review the following conditions for your permit:

- 1. A pre-program meeting with state seismic inspector Tom Torstenson may be required. You must contact him at 701-290-1546 (cell) or 701-227-7436 at least 24 hours prior to any exploration operations.
- 2. All variances for distance restrictions are to be furnished, and a pre-plot map displaying any source points that do not comply with the distance restriction rule must be supplied to the inspector.
- 3. The following information must be submitted within 30 days of the completion of the project by the Geophysical Company:
 - a. Completion Report,
 - b. Completion Affidavit,
 - c. Post Plot Map. It must show all water wells, buildings, underground cisterns, pipelines, and flowing springs that fall within the program area and within one half mile of the perimeter of the program.
 - d. SD card or email: <u>ttorstenson@nd.gov</u> with all source and receiver points,
 - e. Letter stating that the Geophysical Company has given all surface owner's a copy of the Section and Chapter of the NDCC as stated in paragraph 5.
- 4. The following information must be submitted within 30 days of the completion of the project by the SUBCONTRACTOR(s) (when applicable):
 - a. Plugging Report
 - b. Plugging Affidavit

- 5. It is required that within seven days of initial contact between the permitting agent and the operator of the land, the permitting agent shall provide the operator of the land and each landowner owning land within one-half mile of the land on which geophysical exploration activities are to be conducted a written copy of NDCC Section 38-08.1-04.1 (Exploration Permit) and NDCC Chapter 38-11.1 (Oil and Gas Production Damage Compensation). The permitting agent shall file an affidavit with this office confirming compliance with such notification. For your convenience, a copy of both Sections are enclosed.
- 6. The permit agent shall notify the operator of the land at least seven days before commencement of any geophysical exploration activity, unless waived by mutual agreement of both parties. The notice must include the approximate time schedule and the location of the planned activity.
- 7. Information regarding the location of water wells, springs, etc.; refer to the following ND State Water Commission Mapservice website, at: http://mapservice.swc.state.nd.us/
- 8. The entire permit can be viewed, as well as the status of various seismic projects in the state, at: https://www.dmr.nd.gov/oilgas/seismic/seismicstats.asp

Should you have any questions regarding this matter, feel free to contact me at 701-328-8020, or Tom Torstenson at the number listed in paragraph 1.

Sincerely,

Todd L. Holweger

Mineral Resources Permit Manager

CC: CGG VERITAS LAND (U.S.) INC.

PO BOX 955

NEW TOWN, ND 58763

GEOPHYSICAL EXPLORATION PERMIT

INDUSTRIAL COMMISSION OF NORTH DAKOTA OIL AND GAS DIVISION 600 EAST BOULEVARD DEPT 405 BISMARCK, ND 58505-0840 SFN 51459 (02-2008)

1) a. Company			Address	13 600					
CGGVeritas			10300 Town Park Drive, Houston, TX 77072						
Contact		Telephone			_	Fax (2.5.2 Control			
Kirsten Anderson			(651) 895-0002				(214) 594-7033		
Surety Company			Bond Amount				Bond Number		
US Specialty Insurance			\$50,000				B000724		
2) a. Subcontractor(s)			Address			7	Telephone		
b. Subcontractor(s) Address						Telephone			
c. Subcontractor(s)			Address				Telephone		
3) Party Manager			Address (local)	Address (local)			Telephone (local)		
TBD			` '	(322)			,		
4) Project Name or Line N	Numbers								
Quatro 3D									
5) Exploration Method (S	hot Hole, Nor	n-Explosive.	2D, 3D, Other)			_			
3D Vibroseis and		-							
6) Approximate Start Date	e				Approximate Compl	etion	Date		
June 1, 2011		December 31, 20			,				
	N MUST BE	NOTIFIED	AT LEAST 24 HOL	URS IN A	ADVANCE OF COM	MEI	NCEMENT OF D	RILL/PLUG OPERATIONS	
7) Location of Proposed I									
Dunn, McKenzie,	-		ın						
		Section			T.			R.	
Section(s),			See attached	See attached list T.					
							R.		
Township(s) Section Section		Т.					R.		
							13.		
		Ť.			_		R.		
(A) Cine of Hole	A 1 6 C	th and a	D-mth 7				No of an		
8) Size of Hole 3-D	Amt of C 5.5 I	-	Depth 60 ft	Sour	ce points per sq. m 131.75	l. 	No. of sq. mi. 121	 Must supply latitudes and longitudes of post-plot 	
Size of Hole 2-D	Amt of C		Depth	Source points per la			No. of In. mi.	source and receiver points on an SD card.	
10) Anticipated special dr	rilling and plu	gging proced	lures?						
11) Enclose a pre-plot ma	ap with propo	sed location	of seismic program l	ines and	powder mag.				
Signed		-7	Title			7	Date		
Perm				Permit Agent			February 17, 2011		
	(This space	e for State					Conditions of	Approval if any	
Permit No.	7020	7	Approval Date	/11					
Approved by	70 W 1	Ma	1 4/1	/		د. د	111	I lofer_	
Title	, , , , , , , , , , , , , , , , , , , 		inde Pagalica				711 200	where	
County Approval Sent	. Ka . 2 %	, Ma	ata) IN	1cha					
		1, 1, 101	*Soormoto		n Reverse Side				

QUATRO 3D

T151N R95W SECTIONS 24, 25, 36

T150N R95W SECTIONS 1, 12, 13

T151N R94W SECTIONS 19-21, 25-36 .

T150N R94W SECTIONS 1-18, 21-24 ·

T151N R93W SECTIONS 29-33

T150N R93W SECTIONS ALL

149N R93W SECTIONS 1-4, 10-12

T151N R92W SECTION 36

T150N R92W SECTIONS 1, 7, 12-14, 18-36 .

T149N R92W SECTIONS 1-12

T151N R91W SECTIONS 31-33 •

T150N R91W SECTIONS 4-9, 16-21, 28-33

T149N R91W SECTIONS 4-9



February 17, 2011

Industrial Commission of North Dakota Oil and Gas Division 600 East Boulevard Dept 405 Bismarck, ND 58505 Attention: Todd Holweger

Dear Mr. Holweger,

Re: Geophysical Exploration Permit for Quatro 3D


This letter is to serve as notice that all landowners within ½ mile of the Quatro 3D project area have been provided a copy of NDCC Section 38-.08.1-04.1 and NDCC Chapter 38.11.1.

Regards,

Kirsten Anderson Permit Agent CGGVeritas PO Box 955

New Town, ND 58763

651-895-0002



Lynn D. Helms - Director

Bruce E. Hicks - Assistant Director

Department of Mineral Resources

Lynn D. Helms - Director

North Dakota Industrial Commission

www.oilgas.nd.gov

March 1, 2011

The Honorable Reinhard Hauck Dunn County Auditor 205 Owens Street Manning, ND 58642-0105

RE:

Geophysical Exploration

Permit #97-0203

Dear Mr. Hauck:


Pursuant to Section 38-08.1-04.2 of the North Dakota Century Code, please be advised that CGGVeritas Land (U.S.) Inc. was issued the above captioned permit on March 1, 2011 and will remain in effect for a period of one year. The entire permit can be viewed on our website at: https://www.dmr.nd.gov/oilgas/seismic/seismicstats.asp

Should you have any questions, please contact our office.

Sincerely,

Todd L. Holweger

DMR Permit manager



Lynn D. Helms - Director

Bruce E. Hicks - Assistant Director

Department of Mineral Resources

Lynn D. Helms - Director

North Dakota Industrial Commission

www.oilgas.nd.gov

March 1, 2011

The Honorable Joan Hollekim Mountrail County Auditor P.O. Box 69 Stanley, ND 58784

RE:

Geophysical Exploration

Permit #97-0203

Dear Ms. Hollekim:


Pursuant to Section 38-08.1-04.2 of the North Dakota Century Code, please be advised that CGGVeritas Land (U.S.) Inc. was issued the above captioned permit on March 1, 2011 and will remain in effect for a period of one year. The entire permit can be viewed on our website at: https://www.dmr.nd.gov/oilgas/seismic/seismicstats.asp

Should you have any questions, please contact our office.

Sincerely,

Todd L. Holweger

DMR Permit manager



Lynn D. Helms - Director

Bruce E. Hicks - Assistant Director

Department of Mineral Resources

Lynn D. Helms - Director

North Dakota Industrial Commission

www.oilgas.nd.gov

MARCH 1, 2011

The Honorable Frances Olson McKenzie County Auditor P.O. Box 543 Watford City, ND 58854-0543

RE:

Geophysical Exploration

Permit #97-0203


Dear Frances Olson:

Pursuant to Section 38-08.1-04.2 of the North Dakota Century Code, please be advised that CGGVERITAS LAND (U.S.) INC. was issued the above captioned permit on MARCH 1, 2011 will remain in effect for a period of one year. The entire permit can be viewed on our website at: https://www.dmr.nd.gov/oilgas/seismic/seismicstats.asp

Should you have any questions, please contact our office.

Sincerely,

Todd L. Holweger DMR Permit Manager



Lynn D. Helms - Director

Bruce E. Hicks - Assistant Director

Department of Mineral Resources

Lynn D. Helms - Director

North Dakota Industrial Commission

www.oilgas.nd.gov

MARCH 1, 2011

The Honorable Leslie Korgel McLean County Auditor P.O. Box 1108 Washburn, ND 58577-1108

RE:

Geophysical Exploration

Permit #97-0203

Dear Ms. Korgel:

Pursuant to Section 38-08.1-04.2 of the North Dakota Century Code, please be advised that CGGVeritas Land (U.S.) Inc. was issued the above captioned permit on MARCH 1, 2011 and will remain in effect for a period of one year. The entire permit can be viewed on our website at: https://www.dmr.nd.gov/oilgas/seismic/seismicstats.asp

Should you have any questions, please contact our office.

Sincerely,

Todd L. Holweger DMR Permit manager

