

600 E BOULEVARD AVE BISMARCK, ND 58505

									OCT 200	f			
PERMIT NO.: 97 - 0060							EZ ME						
SHOT HOLE OPERATIONS:						*NON-EXPLOSIVE OPERA DONS							
							V.5.						
SECTION 1													
GEOPHYSICAL CO						_							
TRACE	VEN ND NUMBER	<u> 7 تدرد</u>	E.S	Exph	CRAI	COUNTY	/e).						
PROJECT NAME AND NUMBER:  STATE LINE EXTENSION 3-D						COUNTY(S):							
TAWNSHIP(S).						RANGE(S):							
DRILLING &	PTICCING		ACTORS:					105 1	N				
SUME													
DATE COMMENCE	D:	i				DATE CO	MPLETED	<del> </del>	1 - 1				
	05	101	101			<u>.</u>		<u> </u>	131/	$\Omega$			
SECTION 2								·	,				
FIRST S.P. #;						LAST S.P. #:							
LOADED HOLES (	UNDETONA	TED SHOT	POINTS)		_								
S.P. #'e:													
CHARGE SIZE::	_							<del>.</del>					
DEPTH:				1				_				<del> </del>	
REASONS HOLES	WERE NOT	L SHOT,											
				_ ~	_								
ALL	SHO	315	U E K	E I	ELON	AIEL	2						
		_											
SECTION 3													
FLOWING HOLES	AND/OR	BLOWOI	TES:			<b>,</b>							
S.P.#'s	AND/OR	BLOWO	J10•										
NI	4												
7'	ı												
PROCEDURE FOR	R DI LIGGIN	G EI OWI	NG HOLES	- AND/01	R BLOWOL	TS:					<del></del>		
		G FLOW	NO NOLLS	, 11(1)	,,,,,,,,,,,,,,,,,,,,,,,,,,,,,,,,,,,,								
N/F	<i>\</i>												
, .	-												

Include a 7.5 minute USGS topographic quadrangle map or a computer generated post-plot facsimile of the approximate scale displaying each individual

\*Non-Explosive Operations - Complete Section 1 and Affidavit.

shot hole, SP #, line #, and legal location.

### AFFIDAVIT OF COMPLETION (GEOPHYSICAL CONTRACTOR)

STATE OF NORTH DAKOTA ) COUNTY OF )
Before me,, a Notary Public in and for the said  County and State, this day personally appeared who  being first duly sworn, deposes and says that (s)he is employed by, that (s)he has read North Dakota
Century Code Section 38-08.1, that the foregoing seismic project has been completed in accordance with North Dakota Administrative Code Rule 43-02-12 and that the statements on the reverse side of this document are true.
Geophysical Contractor Representative
Subscribed in my presence and sworn before me thisday of,,
Notary Public
My Commission Expires

September 20, 2001

Mr. Dave Wismiewski Trace Ventures Exploration, Inc. 4500 W. Illinois, Ste. 118 Midland, TX 79703

> RE: State Line Extension 3-D ND Permit # 97-0060

Dear Mr. Wismiewski:

In reviewing the records of the above captioned seismic permit, we find that we have not received a seismic completion report, post-plot map, or any seismic hole plugging records pursuant to section 43-02-12-06 of the North Dakota Administrative Code. (enclosed)

We have enclosed for your convenience a copy of a blank seismic completion report for you to complete and return within 10 days of receipt of this letter. We will also accept SEG P-1 coordinates of source and receiver points in place of a post-plot map.

Should you have any questions regarding this matter, feel free to contact me at the number listed below or email me at dch@saturn.ndic.state.nd.us.

Sincerely,

David C. Hvinden Geophysical Regulation Supervisor

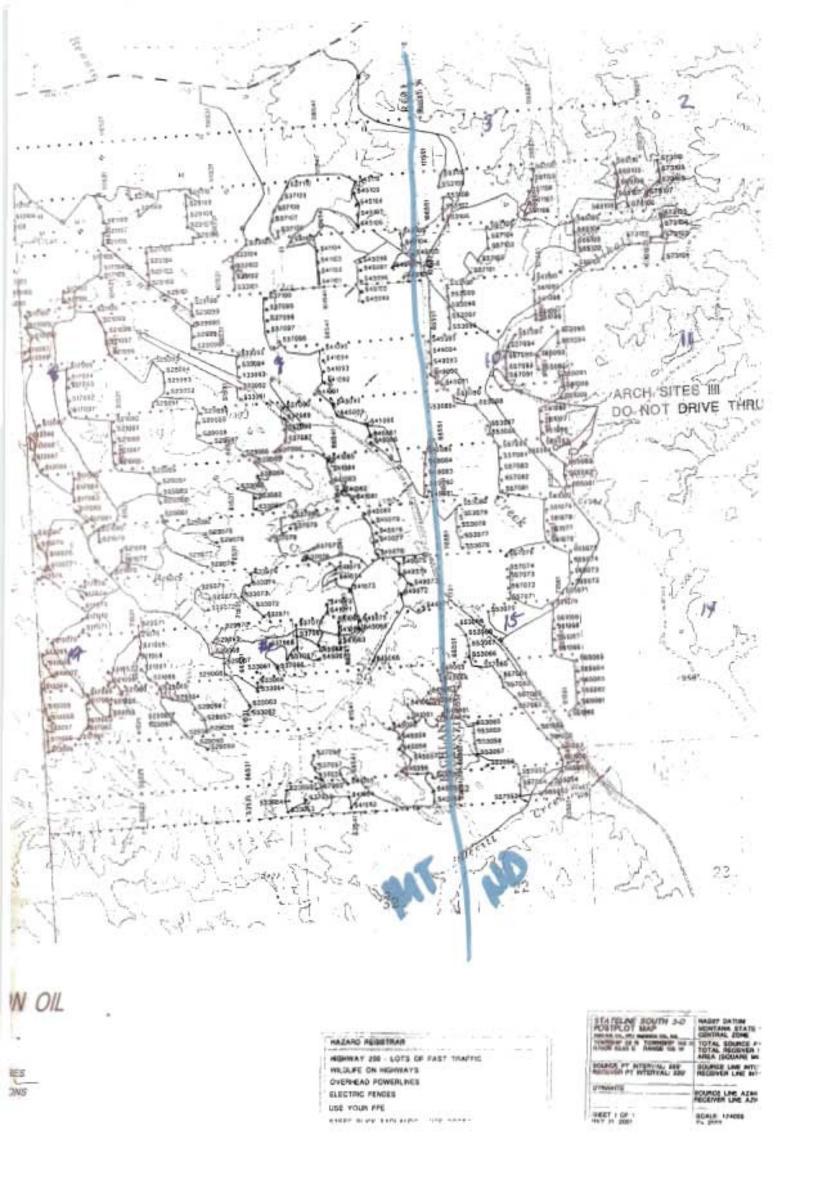
cc: Mark Mahlen Summit Drilling and Hole plugging East Scenic Subdivision, RR 4, Box 109 Williston, ND 58801

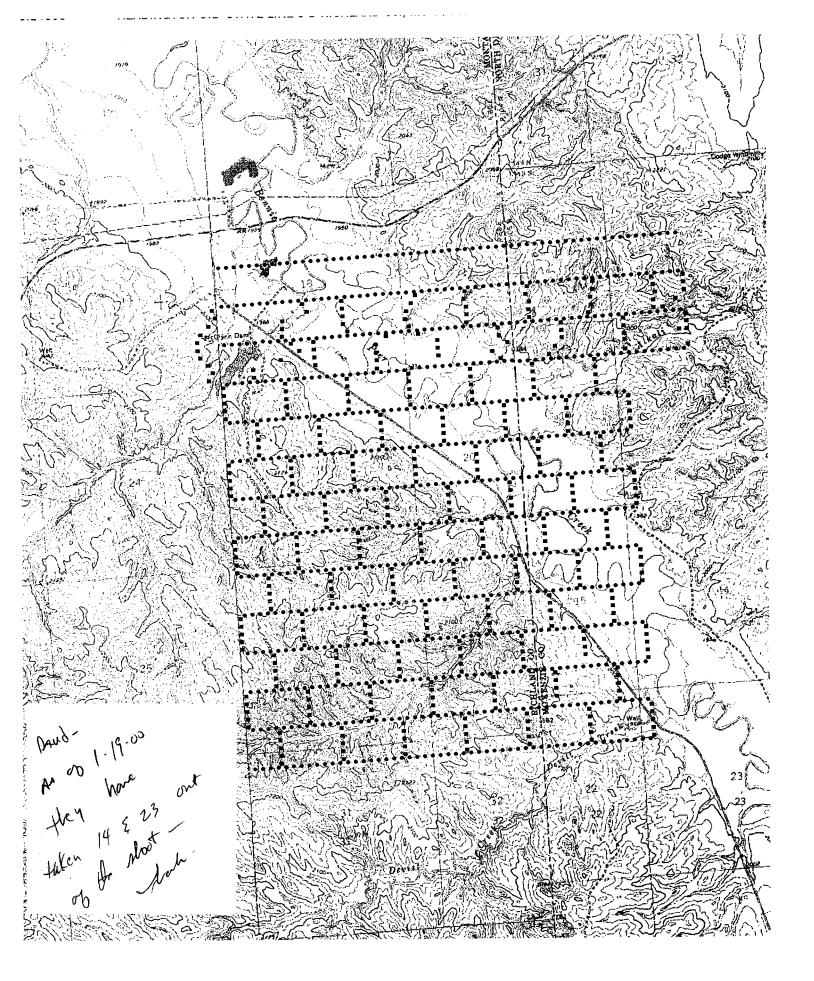


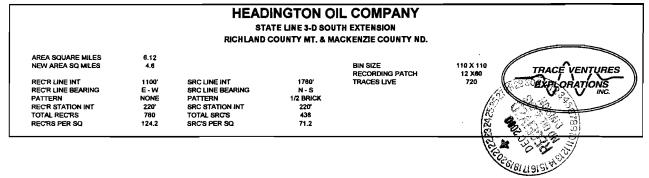


600 E BOULFVARD AVE BISMARCK, NO 58505

							1 12 12	•				
1) a. Company:				Ad	dress:		Vi.					
;   Trace Ventures Exploration, Inc.				4500 W Illinois, Suite 118, Midland, TX 79703								
Contact: Dave Wismiewski					Telephone: 915-520-1585				Fax: 915-520-1586			
Surety Company. St Paul Fire & Marine					Bond Amount: \$50,000.00				Bond Number: JX8395			
2) a. Subcontractor(s):					dress:			Telephone:				
Summit Dr				Williston, ND				406-963-2500				
b. Subconta	ctor(s):			Address:				Telepho	Telephone:			
c. Subcontra	ctor(s):			Address:					Telephone:			
3) Party Manage Mark Mich	3) Party Manager: Mark Michaelsen					ois, Suite III	1 '	Telephone: 03 915-520-1585				
4) Project Name	or Line Numbers	·:		1	_	-	•					
	e Extension											
5) Exploration M	lethod (Shot Hole	, Non-E	rplosive,	2D,	3D):							
Shot Hole	3-D									•		
6) Approximate	<b>Drilling Start Dat</b>	e:			Approximate Completion Date:							
1-15-01					4-1-01							
THE COMMIS	SSION MUST BE	NOTIFIE	D AT LEA	AST	24 HOURS IN	I ADVANCE O	F COMMENCEMEN	T OF DRI	LL/PLUG (	PERATIONS		
7) Location of P McKenzie	roposed Project -	County										
Section(s), To	ownship(s) & Ran	ge(s)		Se	2,3,10,1	1,15,22	T 148 North		R 105	West		
				Se	Ç.		τ	_	R			
				Se	<b>3.</b>		T		R			
	,			Sec	3.		T		R	•		
8) Size of Hole Amt. of Charge Depth Shots p			<del></del>			Identifying Marks Used on Nonme			- Plug			
		]	Mi.(sq.	g.mi.} (sq. mi.)		Geophysical	ID a. Plugger ID	b. Plugger ID		c. Plugger ID		
4.75"	10# powder	60'	90		12.3	#60	7					
9) Anticipated s N/A	pecial drilling and	pluggin	g proced	ures	)				l l			
10) Enclose a pr	e-plot map with p	proposec	location	of s	eismic progra	am lines and p	owder mag.					
Signed.				Tit	- <u> </u>				Date:			
5- Co Kal				Agent for Trace Ventures Explorations, Inc.					12-19-00			
	(This spa	ce for St	ate offic				Condit	ions of Ap	proval if an	ıy: a `.		
Permit No.: 97	7060	_	-	Apı	proval Date: /2	127/00	lacitify singue	e pluye	N/# 4 1. ven urti	O and drella		
Approved By.	mid the	1					und plugger I	d'regis	entativ	Kin Meuter		
Title: Elisabilities	in Regula	ti x	lencen	ere e	. — <del>——</del> _		781.727 7431	peros to	any du	Eling All		
County Approval S	Sent: Milit	urgie	<del>/</del>				12 781-227-7436 Variances must	be fur	us to Se	on request.		
	1.(1./6.	.viget		• Se	e Instructions	On Reverse S		11/	1 111	, 12/./		
				36	o monucions	OH HEAGISE 1		Wash	Li ffe	-727/00		







### NORTH DAKOTA INDUSTRIAL COMMISSION

## OIL AND GAS DIVISION

Lynn D. Helms DIRECTOR http://explorer.ndic.state.nd.us

Bruce E. Hicks ASSISTANT DIRECTOR

December 27, 2000

Brent Kallevig PO Box 55 Sidney, MT 59270

RE: GEOPHYSICAL EXPLORATION PERMIT NO. 970060

STATE LINE EXTENSION 3-D

MCKENZIE COUNTY, NORTH DAKOTA

Dear Mr. Kallevig:

This letter will verify the approval of the above-captioned Geophysical Permit effective December 27, 2000.

Please feel free to contact Mr. David Hvinden, Geophysical Regulation Supervisor if you should have any questions.

Sincerely,

Marge Rixen
Legal Assistant

/nr

#### NORTH DAKOTA INDUSTRIAL COMMISSION

# OIL AND GAS DIVISION

Lynn D. Helms DIRECTOR http://explorer.ndic.state.nd.us

Bruce E. Hicks ASSISTANT DIRECTOR

December 27, 2000

The Honorable Frances M. Olson McKenzie County Auditor P.O. Box 543 Watford City, ND 58854

> RE: Geophysical Exploration Permit # 97-0060

Dear Ms. Olson:

Pursuant to Section 38-08.1-04.2 of the North Dakota Century Code, please be advised that Trace Ventures Exploration, Inc. was issued the above captioned permit on December 27, 2000 and will remain in effect for a period of one year.

Should you have any questions, please contact our office.

Sincercly,

David C. Hvinden

Geophysical Regulation Supervisor

DCH/dh





#### **BRENT L. KALLEVIG**

P. O. Box 55 Sidney, Montana 59270

OFFICE: 406-488-4243

FAX: 406-488-4243 email: argos@midrivers.com

December 19, 2000

North Dakota Industrial Commission Attn: David Hvinden 600 E Boulevard Ave. Bismarck, ND 58505

Re: State Line Extension 3-D seismic shoot

Township 148 North, Range 105 West, 5th P.M.

Sections 2.3.10,11,15,22

Dear David,

Enclose please find Geophysical Exploration Permit, pre plot map and check in the amount of \$100.00. I have filled out the permit as if everything is the same, if not I will contact you. I know that want to start in January and try to be completed ASAP, so to not bump heads with surface owners putting in their crops.

If you have any questions, please give me a call at the above numbers. I will make sure that Trace is aware that before drilling, your office is contacted. Myself or Gary McCartney, 406-482-7848, will monitor this shoot from this end, making sure that everything is handled properly.

Thanks again for all your help, and for the nice visit.

C. Kay

Sincerely

Brent L. Kallevig