SEISMIC COMPLETION REPORT INDUSTRIAL COMMISSION OF NORTH DAKO OIL AND GAS DIVISION SFN 51456 (11 97)	TA 600 E BOULEVARD AVE BISMARCK, ND 58505					
PERMIT NO .: - 77-0059	REF. SUD					
SHOT HOLE OPERATIONS:	"NON-EXPLOSIVE OPERATION OF OUR CAS					
SECTION 1	1100019575 ²⁰¹					
GEOPHYSICAL CONTRACTOR: Trace Centures Explanate	and fre.					
PROJECT NAME AND NUMBER: DORE 3-D	COUNTY(S): 7/1 C Kensie					
TOWNSHIP(S): TISIN	COUNTY(S): 7/1? Kenzee RANGE(S): R104W					
PERMITTED BY: A Redmond						
DATE COMMENCED: Jan 2001 - 17	DATE COMPLETED: Let. 2001 - 4					
SECTION 2						
FIRST S.P. #:	LAST S.P. #:					
LOADED HOLES (UNDETONATED SHOT POINTS)						
S.P. #'s:						
CHARGE SIZE::						
DEPTH:						
REASONS HOLES WERE NOT SHOT:						

SECTION 3

FLOWING HOLES S.P.#'s

PROCEDURE FOR PLUGGING FLOWING HOLES:

Include a 7.5 minute USGS topographic quadrangle map or a computer generated post-plot facsimile of the approximate scale displaying each individual shot hole, SP #, line #, and legal location.

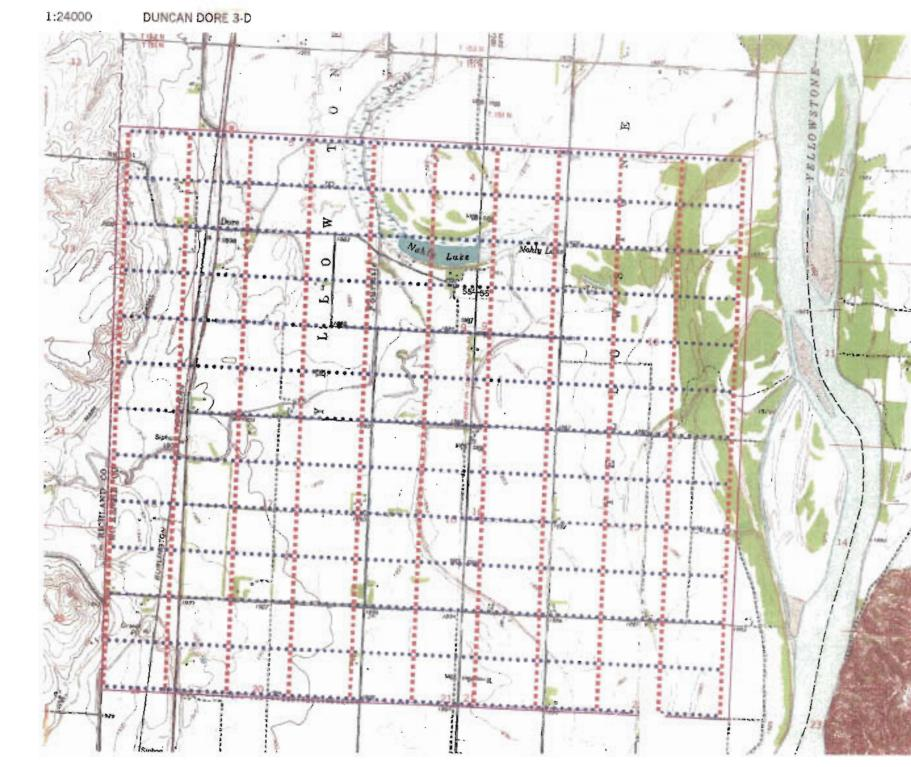
*Non-Explosive Operations - Complete Section 1 and Affidavit.


AFFIDAVIT OF COMPLETION (GEOPHYSICAL CONTRACTOR)
STATE OF NORTH DAKOTA))
COUNTY OF STREE)
Before me, STEPHENT H. BRANDOM, a Notary Public in and for the said County and State, this day personally appeared flunck flootmone who
being first duly sworn, deposes and says that (s)he is employed by Thack
Ventures Exploration fre., that (s)he has read North Dakota
Century Code Section 38-08.1, that the foregoing seismic project has been completed in
accordance with North Dakota Administrative Code Rule 43-02-12 and that the statements on
the reverse side of this document are true.
Geophysical Contractor Representative
Subscribed in my presence and sworn before me this $\frac{\sigma_{\beta}}{d}$ day of FEBLU they , $\frac{2m_{1}}{d}$.
Notary Public
My Commission Expires


---.

GEOPHYSICAL EXPLORATION PERMIT INDUSTRIAL COMMISSION OF NORTH DAKOTA OIL AND GAS DIVISION SFN 51459 (11-97)

1) a. Company:	Enturis	ann.	Acc		dress:	Alina	Â	ante 118	7120	Clarid	G. 191103
Contrati	-		<i>[]</i>		ephone:				Fax:		
-41 16	dimond			915-520-1585					915-520-1586		
Surety Company	/· _			Bond Amount:					Bond Number:		
At Janic	Levie + M2	2 & L. , L ()	Ins. Co		ده م مراجع	- 5	0.	000.	JX8395-V		
2) a. Subcontra				Ad	dress:		- /	- 100	Telephone:		
b. Subcontad	ctor(s):			Address:					Telephone:		
c. Subcontra	ctor(s):			Ad	dress:				Telephone:		
3) Party Manage	er:			Ad	dress:				Telephone:		
4) Project Name or Line Numbers:									STATISTICAL STATISTICAL		
	lethod (Shot Hole			2D,	3D):						COLORI 950
) witheas		•								
	Drilling Start Date					Approximate	Com	pletion Date:			
	SAD					Dia					
	SSION MUST BE	NOTIFIED	O AT LEA	ST	24 HOURS IN	· · · · ·			OF DRI	L/PLUG	OPERATIONS
7) Location of P アリクク	roposed Project - Kenzie (County	larth	/ / ·	haket	L- a1	1			1	
Section(s), Township(s) & Range(s) 5/2 Lec 3, 4, 5 SEY Lee 6 E2 Lec 7, 18, NE4 Lec 19							т 1.5-111'		R 104(c)		
5/2 dec 3	TIS NEU	Ale C	c 19	Sec				т		R	
Ed Acc	10, 17. 16,	15,		Sec.			т		R		
ND Sto.	20,21.22	R		_							
	T		Choto e	<u> </u>	Sec. T			i vina Miaska Has	R		
of Size of Hole	Amt. of Charge	Deptn	Mi.(sq.r		(sq. mi.)	Geophysical	Identifying Marks Used on Nonmetallic Plug al ID a. Plugger ID b. Plugger ID c. Plugger ID				c. Plugger ID
				,	(1		
9) Anticipated s	pecial drilling and	plugging	procedu	ires?	• •	1					
10) Enclose a pr	e-plot map with p	proposed	location	ofs	eismic progra	am lines and po	owde	er mag.			
Signed: (1)				Titl	e:					Date:	
A.J.	Red inco	plannet a gent				12-19.00					
1	(This spac	ce for St	ate office	e use	e)				ons of Ap		•
Permit No.: 97	- 0059			Арр	oroval Date: 6	1a7/co	Not	ify county	, lan	d'ound	is, and
Approved By:	und E. Hu	de_			<u>.</u>		stat	t fuld re	picsen	tative	Man March
Permit No.: 97-0059 Approval Date: B/37/00 Notify county, landowners, and Approved By: Maude C. Hade state field representative kin Martin Title: Lophypical Regulate Auguruson 0 701-227-7436 prior to vebroseis County Approval Sent: m. 4											
County Approval	Sent: Micken	sie					ope	ration .	1.	1_1	O Mal
Questio	is plene	0 Call	?	*Se	e Instructions	s On Reverse S	ide	le	VanPe	10 HL	124/00







SOURCE LINE BURBLARY ADDRESS LINE BURBLARY									POSTFLOT MAP MICHAEL OF, MA TONNER DA H	NAUET DATUM MONTH DANOTA STATE PL NORTH SIME TUTAL BOURDS PTE THE		
LINE NO.	8.0L	6.0.L		LINE NO.	BOL	E.O.L.		HEHWAY 58 - LOTE OF FAST TRAFFIC	MANDE MA W	AND A DECEMPT PTE No.		
501	101	172	72	101	501	880	95	FROZEN RIVER DHAMES, - STAY OFF OF KE IS	ROACE PT BILLION, 227 ROBORS PT BILLION, 127	Restaure Line attended,		
508	101	172	72	167	901	680	80	RABADAD TRACKS - LOCK DOTH WAYE - NO ARMS	VERCEN			
12	401	172	72	12	納	340	80	DEEP BHOW COVERED DRAW DITCHES DD ANOUND - ENOW COULD COLLAPSE WILDLIFE ON HERWAYS	TRACEGE			
618	-01	0.0	72		301	581	80					
800	- 101	98	72	18	501	880	80		AND ANY 25 HORE	SCALD 19000		
841	101	0.5	72	123	800	880	60	OVERHEAD POWERLINES	The state state	And the second se		
548	101	03	35	121	108	880	80	WED NORBE	DALES TATULATION AND THE OWNER			
857	101	02	72	101	601	880	85	ELECTRIC PENCES		AMENO		
885	801	02	72	137	501	860	80	LISE YOUR FITS				
878	101	125	72	143	501	840	.80	1000 C 000 C 200		sente the rate of		
881 121	678	72	348	901	880	40		· · ··································	THE DESIGN AND			
		TOTAL.	798	10.0	901	880	80		-0			
				101	501	580	80					
				167	501	899	80			-		
				175	MP1	880	80		* ***	(0)		
					-	JATOT.	1040	the second se	() ·	(O)		

NORTH DAKOTA INDUSTRIAL COMMISSION

<u>IL AND GAS DIVISION</u>

Lynn D. Helms DIRECTOR http://explorer.ndic.state.nd.us

Bruce E. Hicks ASSISTANT DIRECTOR

December 27, 2000

G.J. Redmond 4769 KG Road Belfield ND 58622

RE: GEOPHYSICAL EXPLORATION PERMIT NO. 970059 DORE 3-D MCKENZIE COUNTY, NORTH DAKOTA

Dear Mr. Redmond:

This letter will verify the approval of the above-captioned Geophysical Permit effective December 27, 2000.

Please feel free to contact Mr. David Hvinden, Geophysical Regulation Supervisor if you should have any questions.

Sincerely,

ange lifen Marge Rixen

Legal Assistant

/nır

NORTH DAKOTA INDUSTRIAL COMMISSION

<u>IL AND GAS DIVISION</u>

Lynn D. Helms DIRECTOR http://explorer.ndic.state.nd.us

Bruce E. Hicks ASSISTANT DIRECTOR

The Honorable Frances M. Olson McKenzie County Auditor P.O. Box 543 Watford City, ND 58854 December 27, 2000

RE: Geophysical Exploration Permit # 97-0059

Dear Ms. Olson:

Pursuant to Section 38-08.1-04.2 of the North Dakota Century Code, please be advised that Trace Ventures Exploration, Inc. was issued the above captioned permit on December 27, 2000 to perform a vibroseis program and will remain in effect for a period of one year.

Should you have any questions, please contact our office.

Sincerely.

David C. Hvinden Geophysical Regulation Supervisor

DCH/dh