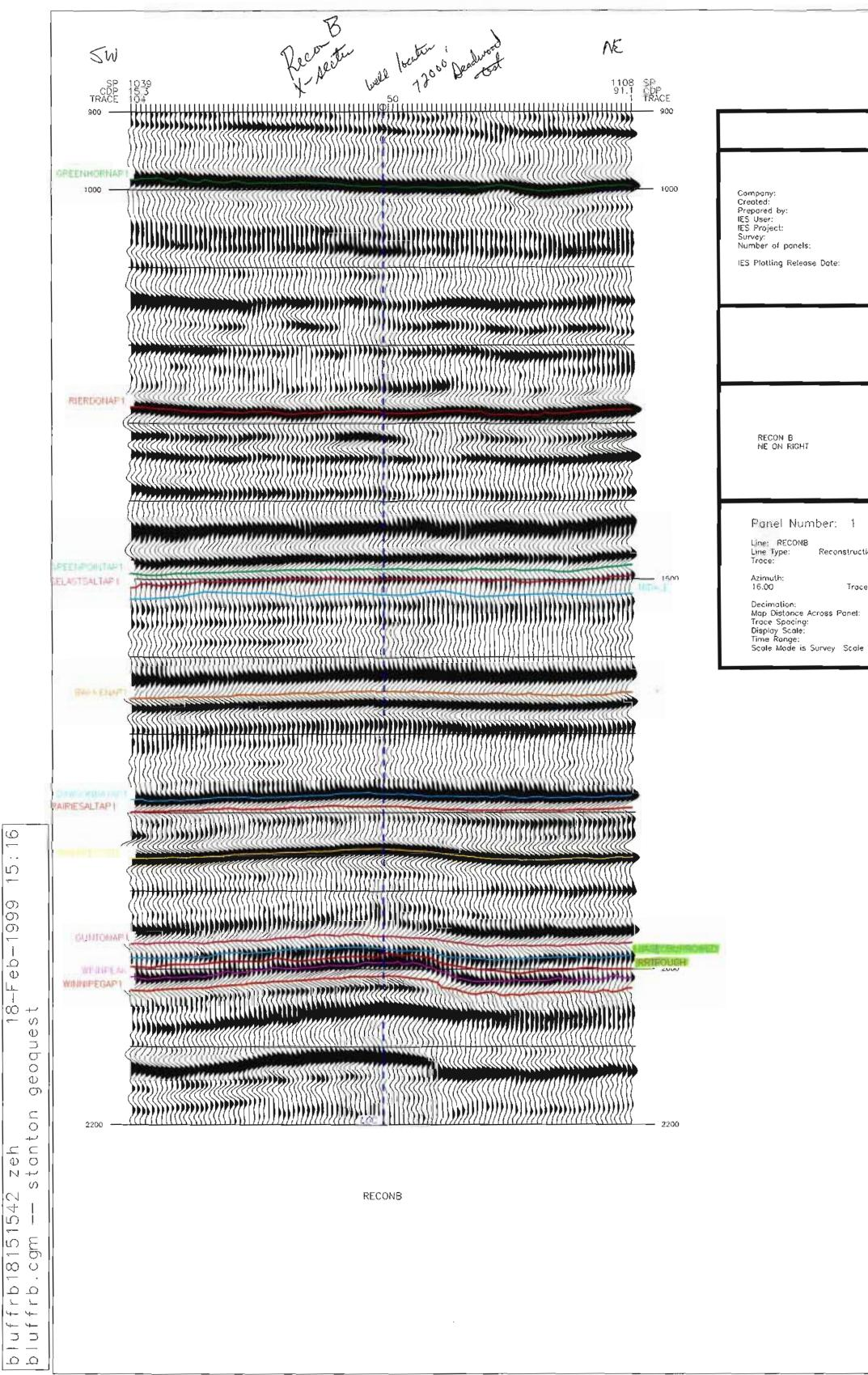
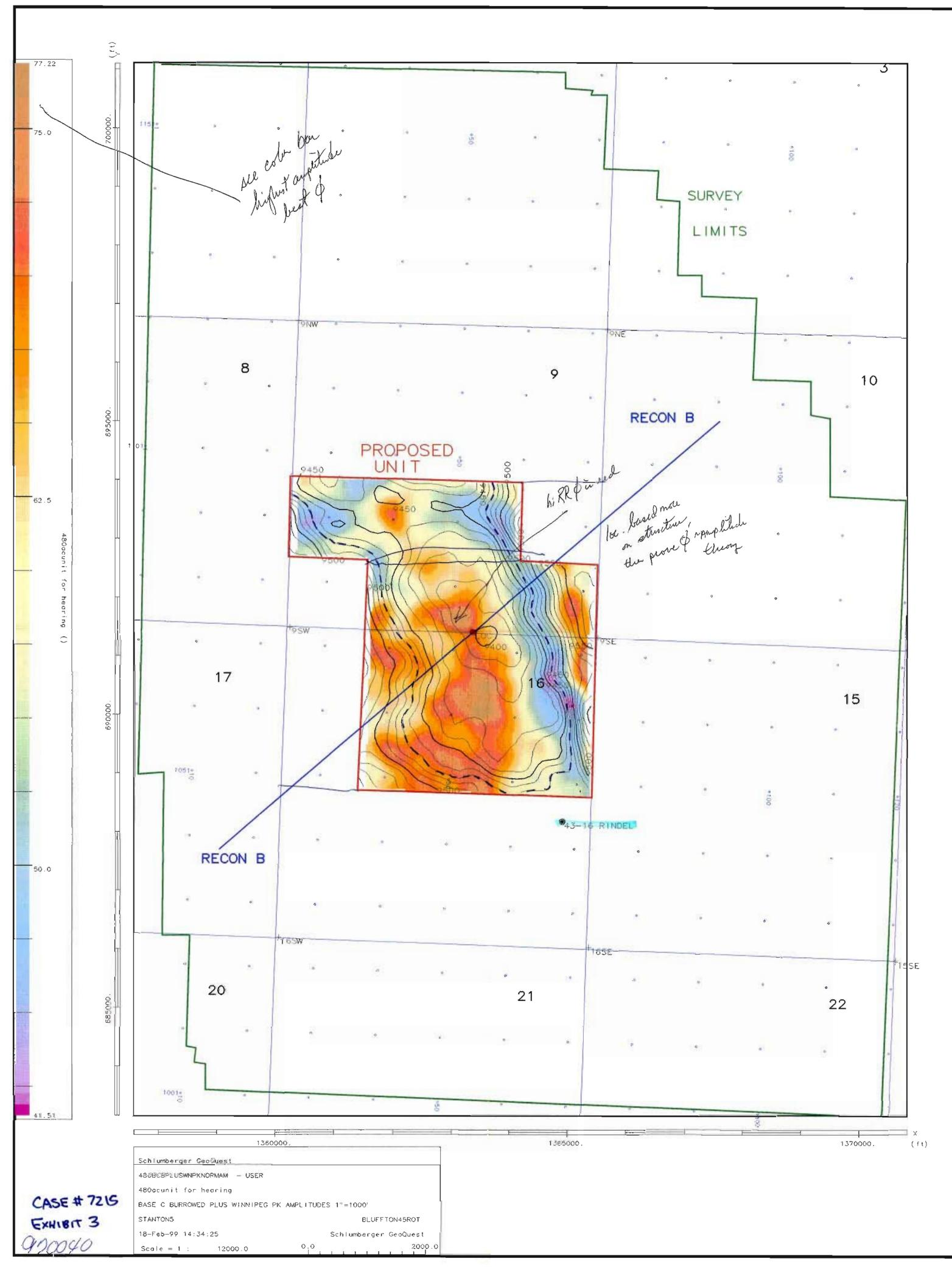


1.ne 1064 57 63

910040



	CASE 7215	9.20.70
BLUFFTON		
	JORDAN EXP 18-Feb-99 15:15 STANTON5 BLUFFTON B45 1 02/16/94	
GeoQuest		
tion Cut Object ID: RECONB Version: 1-104 CDP: 91-15 SP: 92.0 Polarity: Reverse	2 1108-1039	
92.0 Polarity: Reverse es/Inch 10.00 Inches/Second 1 135246.02Inches 1313.07Inches 21009.09 Inches/Inch 900=2200 Milliseconds 2 Volue is100.00		
		10
		11 1
		bluffrb18151542 zeh bluffrb.cgm stanton geoguest





GEOPHYSICAL COMPANY

SEISMOGRAPH SURVEYS

508 WEST WALL, SUITE BOD MIDLAND, ILXAS 79701-5010

October 27, 1998

North Dakota Industrial Commission Oil & Gas Division 600 E. Boulevard Ave., Department 405 Bismarck, North Dakota 58505-0840

Attn: Mr. David C. Hvinden

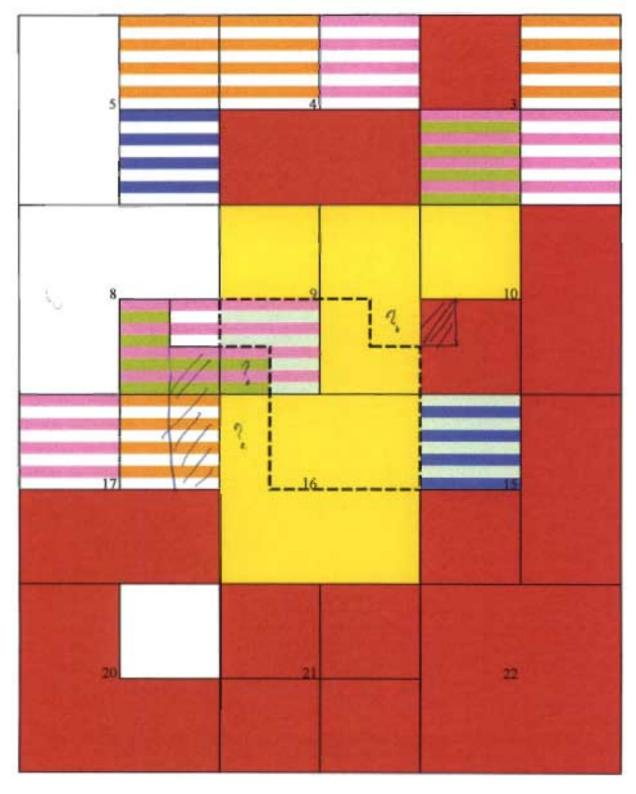


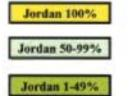
In reference to our Bluffton Job #13798, North Dakota permit #970040, enclosed is a post plot map displaying the location of the source and receiver lines.


Sincerely,

Charles Reed, permit agent

T162N, R96W Divide County, North Dakota



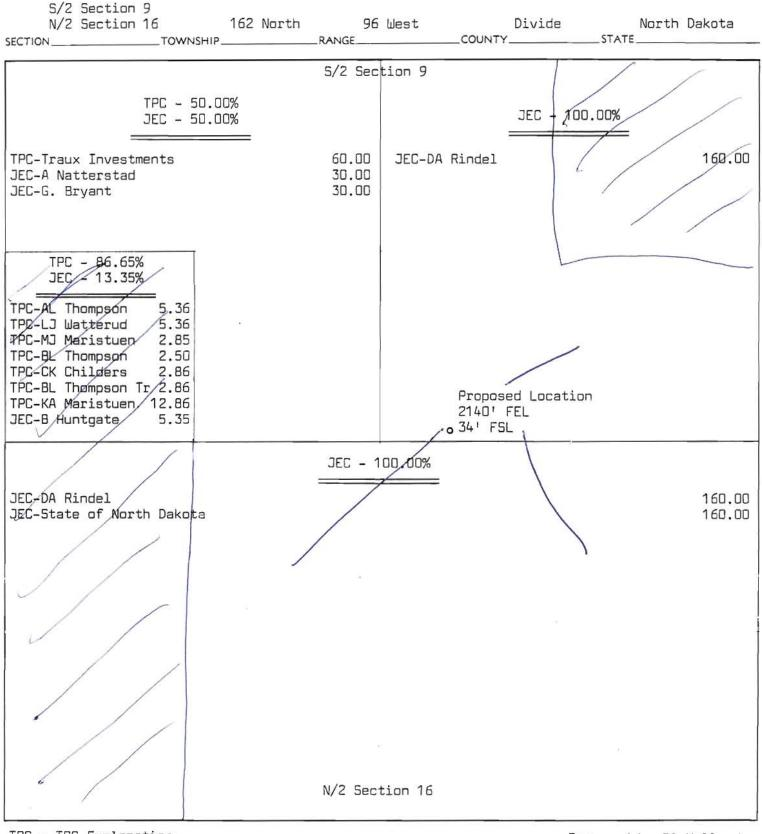




Open/L	nknown
--------	--------

Other 1-49%

Unit Outline



TPC = TPC Exploration JEC = Jordan Exploration Company, L.L.C. Prepared by GA Holland January 22, 1999

Case No. 7215 Exhibit 2



Lynn D. Helms DIRECTOR F.E. Wilborn ASSISTANT DIRECTOR

October 19, 1998

Mr. Bernie Lambert Dawson Geophysical Company 508 West Wall, Suite 800 Midland, TX 79701-5010

RE: Bluffton Job No. 13798 ND Permit No. 970040

Dear Mr. Lambert:

We are in receipt of your seismic completion report, however, we have not received the required post plot maps displaying the location of the source and receiver lines and exact location of the source points.

Please submit this map at your earliest convenience.

Sincerely,

David C. Hvinden Geophysical Regulation Supervisor

DCH/dh

NORTH DAKOTA INDUSTRIAL COMMISSION

<u>IL AND GAS DIVISION</u>

Lynn D. Helms DIRECTOR F.E. Wilborn ASSISTANT DIRECTOR

October 12, 1998

Mr. Bernie Lambert Dawson Geophysical Company 508 West Wall, Suite 800 Midland, TX 79701-5010

RE: Bluffton Job No. 13798 ND Permit No. 970040

Dear Mr. Lambert:

Our records indicate that the above captioned seismic program was completed September 29, 1998. Please be advised that on any subsequent programs our agency will require a pre-program meeting between our field representative and the geophysical exploration company field supervisor.

Should you have any questions with regard to this matter, feel free to contact our office.

Sincerely,

David C. Hvinden Geophysical Regulation Supervisor

DCH/th



PERMIT NO .: Q -0040 SHOT HOLE OPERATIONS: *NON-EXPLOSIVE OPERATIONS YES **SECTION 1** GEOPHYSICAL CONTRACTOR: DAWSON HEOPHYSICAI COMPANY PROJECT NAME AND NUMBER: B_{14} FF TON TOWNSHIP(S): T_{12} COUNTY(S): Job # 13798 Divide R-96W RANGE(S): -162N DRILLING & PLUGGING CONTRACTORS: DATE COMMENCED: 9/22 DATE COMPLETED: 9 98 '9g 29 **SECTION 2** FIRST S.P. #: LAST S.P. #: LOADED HOLES (UNDETONATED SHOT POINTS) 8.P. #'s: CHARGE SIZE:: DEPTH: REASONS HOLES WERE NOT SHOT:

SECTION 3

FLOWING HOLES AND/OR BLOWOUTS: S.P.#'s	
PROCEDURE FOR PLUGGING FLOWING HOLES: AND/OR BLOWOUTS:	
Include a 7.5 minute USGS topographic quadrangle map or a computer generated post-plot facsimile of the approximate scale d shot hole, SP #_line #, and legal location	isplaying each individual

*Non-Explosive Operations - Complete Section 1 and Affidavit.

AFFIDAVIT OF COMPLETION (GEOPHYSICAL CONTRACTOR)
ALTIDAVIT OF CONFECTION (GEOFTT SICAL CONTRACTOR)
STATE OF NORTH DAKOTA) SEP 1998 RECLICATION ND OIL & GAS DIVISION SEP 1998 SEP
Before me, <u>Shirley Peterman, Clerk of District Court</u> , ax Motory , Rubbic in and for the said County and State, this day personally appeared <u>Max Hanson1</u> who
being first duly sworn, deposes and says that (s)he is employed by <u>Dawson</u>
<u>Geophysical Company</u> , that the has read North Dakota
Century Code Section 38-08.1, that the foregoing seismic project has been completed in
accordance with North Dakota Administrative Code Rule 43-02-12 and that the statements on
the reverse side of this document are true.
Geophysical Contractor Representative
Subscribed in my presence and sworn before me this <u>29th</u> day of <u>September</u> , <u>1998</u> .
Notary Public <u>Chiley</u> <u>Acternan</u> SHIRLEY <u>BETERMAN</u> Eleck of Mance <u>Ence</u> DMde County, Brostly, B. D.E. My Commission Expires <u>Term of Office</u>

•

ł

NORTH DAKOTA INDUSTRIAL COMMISSION

<u>IL AND GAS DIVISION</u>

Lynn D. Helms DIRECTOR F.E. Wilborn ASSISTANT DIRECTOR

August 27 ,1998

Jim Huff Dawson Geophysical 508 West Wall, Ste. 800 Midland, TX 79701-9976

RE: GEOPHYSICAL EXPLORATION PERMIT NO. 970040 BLUFFTON PROSPECT DIVIDE CO.

Dear Mr. Huff:

This letter will verify the approval of the above-captioned Geophysical Permit effective August 25, 1998.

Please feel free to contact Mr. David Hvinden, Geophysical Regulation Supervisor if you should have any questions.

Sincerely,

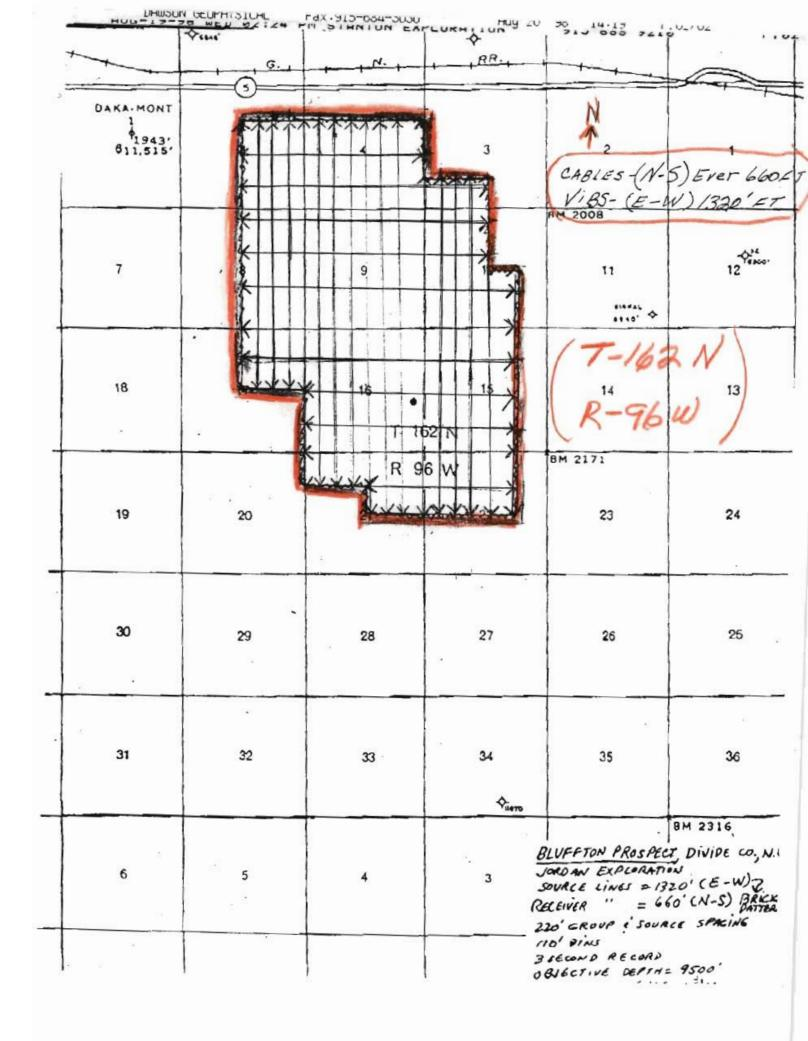
Marge Rixen

Legal Assistant

/mr cc: Duane Brown Golden Hub Motel Room 139 Crosby, ND 58730

GEOPHYSICAL EXPLORATION PERMIT INDUSTRIAL COMMISSION OF NORTH DAKOTA OIL AND GAS DIVISION SFN 51459 (11-97)						ALS 25 25 27 28 33 33 SOME BOLLING TOBOL AVE: SOMARCX JUN PETIOS 1 ALS ALS ALS ALS ALS ALS ALS ALS ALS ALS							
1) a. Company:	1) a. Company: Address: 508 WEST WAL							SUITE 800 UNISION					
	(T C A I		Adoress: 308 WEST WALL-SUITE 800									
	WSON GEOPHYSICAL MIDLAND-TEXAS-79701-9976 tact: Jim Huff Telephone: Fax:												
1.													
	(OPS SUPERVISOR) Surety Company: LIBERTY MUTALAL				915-681-3001			915-681 - 3000 Band Number:					
					NA AMOUNT: #25,000,00 TWENTY FIVE THOUSAND)								
-LNSURANCE	E-BOSTON,	MAC	2117			FIVE 7	HOUSAND)	QL1-191-010817-805 Telephone:					
2) a. Subcontra	ictor(s):			Add	iress:		Telebuo	ne:					
NONE				_				T (set and set					
b. Subcontad	ctor(s):				Address:		Telephone:						
NONE		·											
c. Subcontra	ctor(s):			Ade	dress:			Telephone:					
NONE								Titat					
3) Party Manage				Add	dress: SAM		•	Telephone: CELL PHONE					
	GILRE				<u>AB</u> ove			915	-336	-0292			
	or Line Numbers				[1	Tant			()			
						<u>T IS</u>	JORDAN	EXP	LOTA	TION)			
	lethod (Shot Hole	_	•										
	XPLO SIV		3D_1	401	<u> 3K) </u>								
6) Approximate-	Drilling Start Date	3:					Completion Date:						
SEPT	15-199	>				<u> 0</u> 17	15-1998						
THE COMMIS	SSION MUST BE	NOTIFIED) AT LEA	ST :	24 HOURS IN	ADVANCE O	F COMMENCEMENT	OF DRIL	L/PLUG (OPERATIONS			
7) Location of P	roposed Project -	County			; ;								
		Da	いエ	DE	•								
						- // - / /							
Section(s), To	woship(s) & Ran	ge(s)		Sec. 3-4-5			T 162N		R 96W				
				Sec	Sec. 8-9-10 I 162 M			R 9642					
				Sec	15-16-1	T 162N	R 96W						
8) Size of Hole	Ann of Change	Denth	Chata		21-22		T 162N			<i>ω</i>			
b) Size of Hole	Amt. of Charge	Depth	Shots p Mi.(sq.r					sed on Nonmetallic Plug D b. Plugger ID c. Plugger ID					
NONE	NONE	Novê	Now		.8								
		-		-	EIGHT)	NONE	NONE	Non	E	NONE			
9) Anticipated s	pecial drilling and	plugging	procedu	res?									
NONE					•								
	e-plot map with p	proposed	location	of s	eismic progra	m lines and po	wder mag,						
Yes (1)	ENCLOSE	D											
Signed:	Hola	~		Titl P	e: ERMIT	ACENT	DAWSON GE	· 0	Date:	- 26-1098			
	(This space	ce for St	ate office				(`∩< / 1 A //	woval if an	<u>r 25-1998</u>			
Permit No.: 97				_	roval Date: 8	brha	subuc ounce	ano	l Cou	ty notificata			
Permit No.: 97-0040 Approval Date: 2 Approved By: // • // • /						<u>ene</u> _	and areas	NUM	to n	aminen 1			
A Walled + Aspedler				(surface owner and county notificater must occur seios to commencement								
The second second	ucal Kequel	tun	Auge	uu		0	A project.	11					
County Approval S	pent: Unide												

*See Instructions On Reverse Side



NORTH DAKOTA INDUSTRIAL COMMISSION

IL AND GAS DIVISION

Lynn D. Heims DIRECTOR F.E. Wilborn ASSISTANT DIRECTOR

-

August 26, 1998

The Honorable Shirley Peterman Divide County Register of Deeds P.O. Box 49 Crosby, ND 58730

RE: Geophysical Exploration Permit #97-0040

Dear Ms. Pcterman:

Pursuant to Section 38-08.1-04.2 of the North Dakota Century Code, please be advised that Dawson Geophysical was issued the above captioned permit on August 25, 1998 and will romain in effect for a period of one year.

Should you have any questions, please contact our office.

Sincerely,

David C. Hvinden _____ Geophysical Regulation Supervisor

DCH/dh