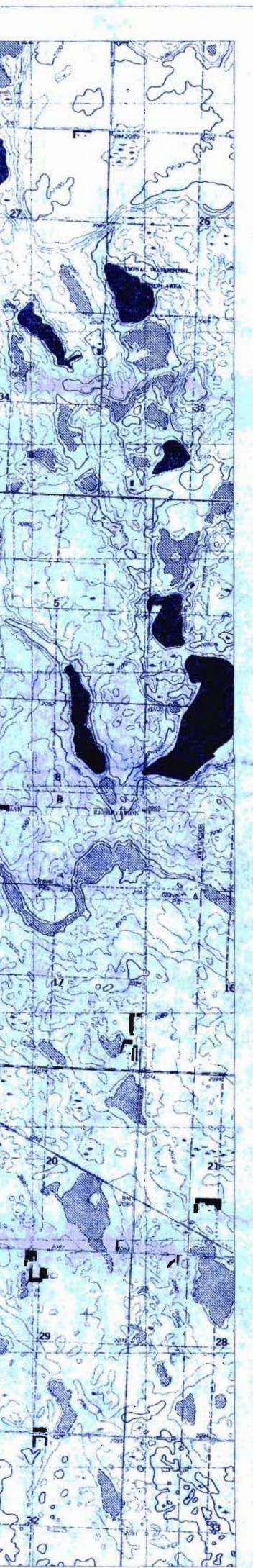


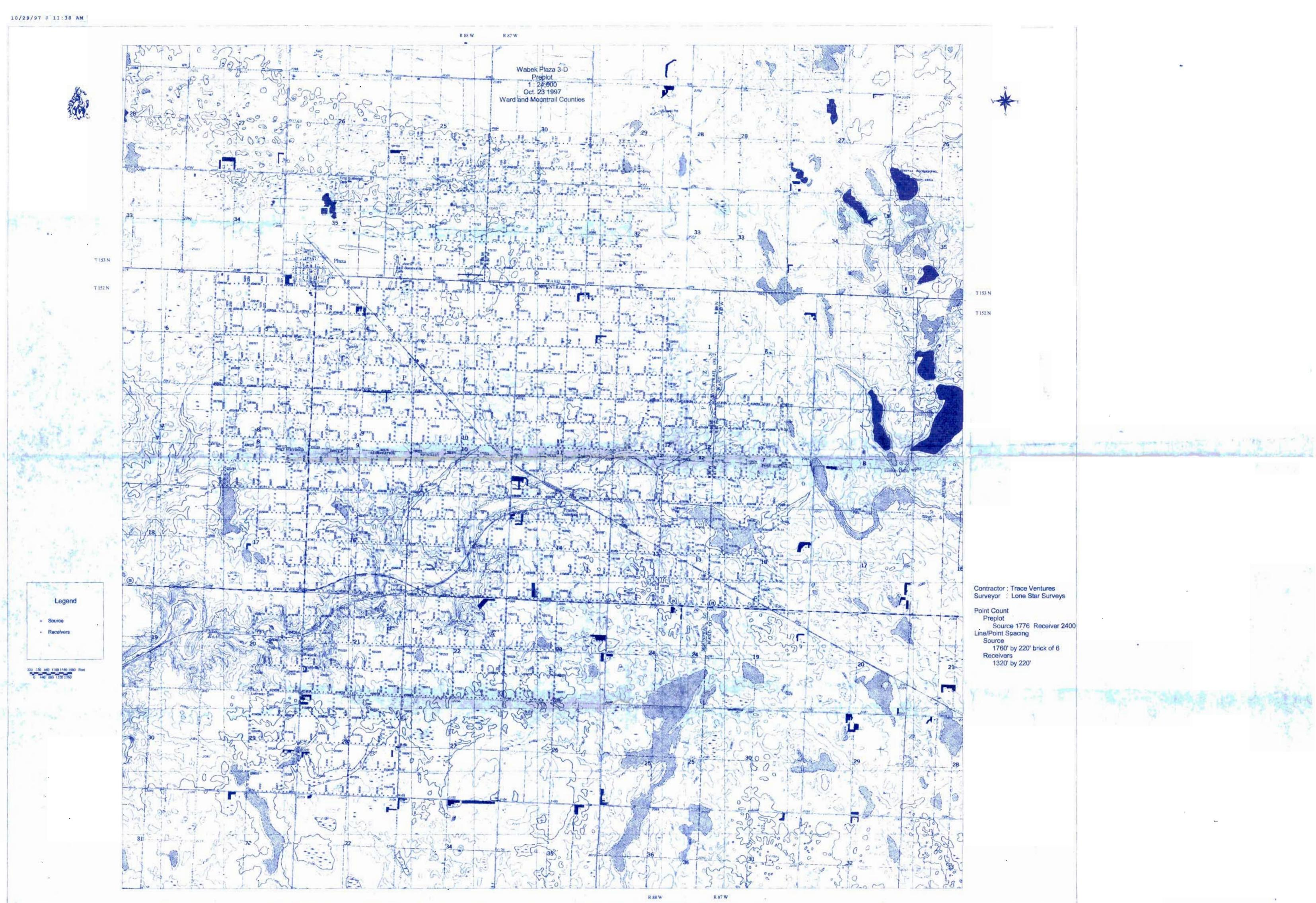
R 88 W	R 87 W			T-T-T- Commission
	1º The		6 161 1530	
2000	Wabek Plaza 3-D Preplot	57-1.	Str. Bitel 17	1 State
	1 : 24,000 Oct. 23 1997	100 Mar 100 Mar 100		
R. There is a second se	Ward and Mountrail Counties	4 5 6 5	My Sings	A- ISAN
0.98 0 3 25	LI INTO		18 51 3. 18	LOS%
C I PH MAN		29	28 28	E Spar
Price 1 Perice in Interna		Hann Charles I		12200
A Constant and a second of the second	Same 1. O. Daniel	Children Constant		
The second Second			in ste it.	So it's
NO WAS AS	and the stand of the second stand	ann de ser ann des mille		90 20 00
Contraction and a second	min the ment	uno	NT CORE	Frank (
and and a set			140 6 Tak	and the second sec
1010 Turin \$57 300 0	ali objili i 10 1	C.C.	33 00 33	34
	and Department of the second	man and and a start	The Gard	DAG
And Constructing	Cateland Cateland State and State	· · · · · · · · · · · ·	- the down of the	File hol
and a start	MARD CO		- THE WORLD	in th
and a second and a second and a second	281.5	entral and a sound and		百百百分
Solo Contration			- AREAN P	
P. D. La I		Tuna - Store		18 1 34
angede	101 100151 107161 11401		- 1 Sic	S. INSPR
and and a stand of the stand	1.1.1.1.1.1		3 8 - A	a share
PLA	terres Proton	E-1013 (= 105-1	CHEN WY	Saddil.
and the second provide the secon	and the second of the second o	I de antigen and the second		Balation
Mar and State		P Strene Sugar	J. C 2 3 52	Per and
genna	Strong Contraction Strong	and a start of the	and a farmer and a sure in	1-50
man har in the second s		G. I. M. R. A. Imieri	man Strang Share	hinks S
The Lind Constant		and are capity into	12 June - 1000 7	A MARTE
	and a second	Aught I have start in the	C. J. Starts	TEL T
And a start of the			artige Linger Lingers	ANI!
The money and the states of the states	and the second	Contraction of the second	and the second s	
O Contraction of the second se				301
STORE STREET		and a straight the straight the	2 6 Car	in the
Tarte Charles terms 15 Trees	And the second second	and a second		SHA
	Sale . 4 gent	2 TAPATA	The state of the state	0, 27, 20
		Carlo Carlo	and the state of the state of	E of the
		I DA P DO BY	COM REF	2020
	A two and	Con Col and Ant	A COLOR OF	and the first
	Marris Constra Marris A.S.C.	Me Ser Start	1 1 C 55-27 E	WE COL
NT25 10020 10020 22 10020		Register and	a strange	200 - 200
		ar a 220 2013	19 19 De	
2000 A Stor of	El El March 55	1. 28 495	Cor Land	B. R. S. S.
N. A.		The base 1	1 the state	18.00
Sale Solo Contract	The set of the	ALT TO THE ALT		Later and
	PQ . ANTR	The state	Sterrer Color	and by
AN AN AND	* Contraction of the	2 (2 °) 1 2	A-THOMCA	10 - 10 - 10 - 10 - 10 - 10 - 10 - 10 -
1/3"	2 1 and	25 25	300000	Sold and
the part of the second se	1 1 (125)	A Start	00000 00000 00000000000000000000000000	Con Con
Sie 1. 22	1 1 53	- DO MARTIN	mar and a second	Merel .
- PREATA	Gua Dig has h	Re Contraction	Ste Stre	0 0 00
10 60 Pa	- D 125	5502 2202	Cree Constant	1. 0
1988 alego Jonatis	-22/200	· A Cherry	520000	John Strang
134 A	THE FIS ITY	36	No So So So	000000
PAR STORE	1:00 2070	PUST V	man 2 2 2	2500
1 ANIA CONSTRAINTO	- Calo: Mana	12 M Pha	39038	R 9 .
	The state of the state	R 88 W	R 87 W	1

R 88 W


R 87 W

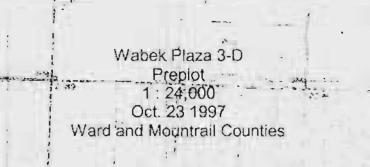


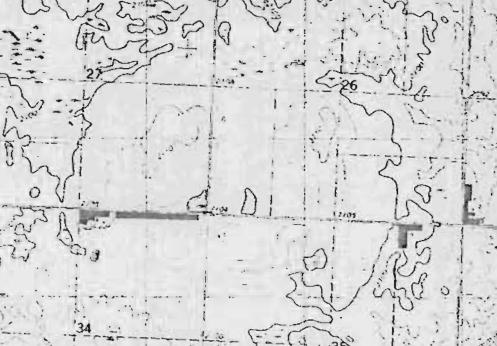
153 N 152 N Contractor : Trace Ventures Surveyor : Lone Star Surveys Point Count Preplot Source 1776 Receiver 2400 Line/Point Spacing Source 1760' by 220' brick of 6 Receivers 1320' by 220'




















R 88 W



Contractor : Trace Ventures Surveyor : Lone Star Surveys

Point Count Preplot Source 1776 Receiver 2400 Line/Point Spacing Source 1760' by 220' brick of 6 Receivers 1320' by 220'



SEISMIC COMPLETION REPORT INDUSTRIAL COMMISSION OF NORTH DAKOTA OIL AND GAS DIVISION SFN 51456 (11-97)

600 E BOULEVARD AVE BISMARCK, ND 58505

PERMIT NO .: 97-0022

*NON-EXPLOSIVE OPERATIONS:

vibroseis

SECTION 1

SHOT HOLE OPERATIONS:

GEOPHYSICAL CONTRACTOR:	
Trace Ventures Exploration Inc	
PROJECT NAME AND NUMBER:	COUNTY(S):
Wabex 3-1)	Mountrail and Ward
TOWNSHIP(S):	RANGE(S):
<u>153N; 152N</u>	88W; 87W
PERMITTED BY: Bruce and Dave Gaugler (Cody Oil of	and Gas)
DATE COMMENCED: Nov 91997	DATE COMPLETED: 2/1997

SECTION 2

FIRST S.P. #:		LAST S.P. #:					
LOADED HOLES (UNDETONATED SHOT POINTS)							
S.P. #'s:						1	
CHARGE SIZE::							
DEPTH:							
REASONS HOLES WERE NOT SHOT:							

SECTION 3

WING HOLES	
#'s	
CEDURE FOR PLUGGING FLOWING HOLES:	
te a 7.5 minute USGS topportubic quadrangia man or a computer opportud part plat factimity of the approximate code disclosing each individu	~
te a 7.5 minute USGS topographic quadrangle map or a computer generated post-plot facsimile of the approximate scale displaying each individu hole, SP #, line #, and legal location.	aı

*Non-Explosive Operations - Complete Section 1 and Affidavit.

AFFIDAVIT OF COMPLETION (GEOPHYSICAL CONTRACTOR)
MONTANA STATE OF NORTH DAKOTA)
COUNTY OF <u>SHERIDAN</u> ,
Before me, <u>Katherine</u> D. Nelson, a Notary Public in and for the said County and State, this day personally appeared <u>Glenda J Redmond</u> who being first duly sworn, deposes and says that (s)he is employed by <u>Trace</u> . <u>Nentures</u> <u>Exploration</u> <u>Thc</u> , that (s)he has read North Dakota Century Code Section 38-08.1, that the foregoing seismic project has been completed in accordance with North Dakota Administrative Code Rule 43-02-12 and that the statements on the reverse side of this document are true.
Geophysical Contractor Representative
Subscribed in my presence and sworn before me this <u>Bth</u> day of <u>December</u> , <u>97</u> .
Notary Public Lathurene D Tielson
My Commission Expires /- /- 200/ My Commission Expires

10/22/97_WED_16:00_F4X_701_323_80	22 ND LADOST COM	(1) : 11 I
GEOPHYSICAL EXPLORATION INDUSTRIAL COMMISSION OF OIL AND GAS DIVISION SEN	PERMIT North Dakota	NOUS DE TAST BOULEVARD NOUS HAREN, HO SASOS NO CL & GAS
1) a. Company	Address	A STATISTICS
Truce Ventures Exp. Inc	PO Box 929 Dickinson ND	58602
Contage	Telephone	Fux
G.J. Redmond	701-225-4655	
Surety Company	Bond ADOUNT	Bond Number
ST Paul Fire and Marine	unlimited	
2) B. Subcontractor(3)	Adress	Talephons
b. Subcontractor(s)	Address	Telephone
c. Subcontractor(6)	Address	Telephone
3) Party Managur	Address	Telephone
4) Project Name of Line Numbers		
5) Exploration Method (Shot hole, Non-Explor	1112 20 10	
	, ve, zv, jv)	
bi Approx. Date Work Will Start	Approx. Date Work Completion	
11-17-97	12-31-97	
7) Location of Proposed Project - County Mountrail + Ward	26 27 m 45 2W	
Section(s), Township(s) & Range(s)	<u>Sec. 25,36</u> <u>T 153N</u>	<u>R 88W</u>
Sec. 7,18 7152NR 87W	sec. 30, 31, 32 r 753N	<u>R 87W</u>
	Sec. 1-5; 8-12; 13-17	8
	Bec20-23;27-28 T 152N	x 88 W
8) Size of Hole Amount of Charge Depth Sho	ta Fer Mild Number of Miles Identifying Ma	ris Used on Nonmetallin Plug
	(sc.mi.) (sq.mi.) Geophysical ID a. Plu	ager ID b. Plugger ID c. Plugger ID
NIA NA MA		
9) Anticipated spacial drilling and plugging	procedures?	
10) Enclose a pre-plot map with proposed inca	tion of selemic program Lines and pouder mag,	
rigned ()	Ticla	Dete
Alenda & Redmand	permit supernisar	11-5-97
	Candie	ions of Approval 11 any(
Permit No.		
197-0022	Approval Dore 11-10.97	
ADDROVER BY DE HE	Approval Dore 11-10.97	
Approved By Auto Ha	11-10.97	
Approved By Auto Ha	Approval Dare 11-10:97 Aufluisin tug 11-10-97	

*Sea Instructions On Reverte Side

<u>IL AND GAS DIVISIO</u>

Wesley D. Norton DIRECTOR F E.Wilborn ASSISTANT DIRECTOR

November 10 ,1997

Tom Paquette Trace Ventures Exploration Inc. 4500 W. Illinois, Ste. 118 Midland TX 79703

RE: GEOPHYSICAL EXPLORATION PERMIT NO. 97-0022 WABEX 3D - Mountrail & Ward Counties

Dear Mr. Paquette:

This letter will verify the approval of the above-captioned Geophysical Permit effective November 10, 1997.

Please feel free to contact Mr. David Hvinden, Geophysical Regulation Supervisor if you should have any questions.

Sincerely,

· .1.1.72-Marge Rixen

Legal Assistant

/mr

NORTH DAKOTA INDUSTRIAL COMMISSION

IL AND GAS DIVISIO

Wesley D. Norton DIRECTOR P.E.Wilborn ASSISTANT DIRECTOR

November 10, 1997

The Honorable Greg Nelson Ward County Administrative Officer 315 3rd Street SE Minot, ND 58701

> RE: Geophysical Exploration Permit #97-0022

Dear Mr. Nelson:

Pursuant to Section 38-08.1-04.2 of the North Dakota Century Code, please be advised that Trace Ventures Expl., Inc. was issued the above captioned permit on November 10, 1997 and will remain in effect for a period of one year.

Should you have any question, please contact our office.

David C. Hvinden Geophysical Regulation Supervisor

DCH/dh

IL AND GAS DIVISIO

Wesley D. Norion DIRECTOR F.E.Wilborn ASSISTANT DIRECTOR

November 10, 1997

The Honorable Karen Eliason Mountrail County Auditor P.O. Box 69 Stanley, ND 58784

> RE: Geophysical Exploration Permit #97-0022

Dear Ms. Eliason:

Pursuant to Section 38-08.1-04.2 of the North Dakota Century Code, please be advised that Trace Ventures Expl., Inc. was issued the above captioned permit on November 10, 1997 and will remain in effect for a period of one year.

Should you have any question, please contact our office.

Singerely

David C. Hvinden Geophysical Regulation Supervisor

DCH/dh