#### NORTH DAKOTA INDUSTRIAL COMMISSION

## OIL AND GAS DIVISION

Lynn D. Helms DIRECTOR

http://explorer.ndic.state.nd.us

F.E. Wilborn ASSISTANT DIRECTOR

October 16, 1998

Ms. Betsy Barnby Reliable Exploration Inc. 868 Parkway Lane Billings, MT 59101

RE: Post Plot Maps

Dear Betsy:

In reviewing our files for the seismic program listed below, our records indicate that you submitted a post plot map displaying the approximate location of the shot line and hole locations.

In an effort to further identify the location of each individual shot hole, we are requesting a map displaying the exact location of the shot holes or a computer file from the survey company identifying the coordinates.

Should you have any questions regarding this matter, feel free to contact our office.

David C. Hvinden

Geophysical Regulation Supervisor

DCH/dh

Brite Prospect BRT-97-1 Mohave North American-Arete Prospect Chauvco-Souris River Prospect Huntford-Wolverine 97 WLV-1 Huntford-Glenburn East 97-GBE-1,2, Fortson-Sherman Deep ND Permit #97-0005 ND Permit #97-0012 ND Permit #97-0014 ND Permit #97-0015 ND Permit #97-0028

PERMIT NUMBER: 97-0016

### **AFFIDAVIT OF PLUGGING (HOLE PLUGGER)**

STATE OF NORTH DAKOTA )
)
COUNTY OF)
Before me, Garan & Buggett, a Notary Public in and for the said County and State, this day personally appeared Large & Managett who being first duly sworn, deposes and says that (s)he is employed by Mumblewell Mrilling, that (s)he has read North Dakota
Century Code Section 38-08.1 and that the foregoing seismic project has been plugged in
accordance with North Dakota Administrative Code Rule 43-02-12 and that the statements on
the attached documents are true.
Hole Plugger Representative
Subscribed in my presence and sworn before me this <u>35</u> day of <u>March</u> , <u>1998</u>
Notary Public Marilign C. Beger
MARILYN I. BEYER  Notary Public, Ward County, ND  My Commission Expires My Commission Expires Nov. 21, 200

#### NORTH DAKOTA INDUSTRIAL COMMISSION

## OIL AND GAS DIVISION

Westey D. Nortan DIRECTOR F.E.Wilborn
ASSISTANT DIRECTOR

March 12, 1998

Mr. Gary Huggett Tumbleweed Drilling & Hole Plugging, Inc. 10120 11th Ave. SE Minot, ND 58701-2440

RE: Seismic Hole Plugging Reports
Arete Prospect - Reliable
ND Permit No. 97-0012

Seismic Hole Plugging Reports Glenburn East - Reliable ND Permit No. 97-0016 Seismic Hole Plugging Reports Souris River - Reliable ND Permit No. 97-0014

Seismic Hole Plugging Reports White Earth 2D - Venture ND Permit No. 97-0021

Dear Gary:

Our records indicate that your company was a plugging contractor for the above captioned program. Please be advised that pursuant to North Dakota Administrative Code Section 43-02-12-06 any person plugging seismic holes must submit a plugging report and affidavit detailing the plugging of each seismic shot hole.


For your convenience we have enclosed a seismic hole plugging affidavit to attach to the requested reports to date.

Should you have any questions with regard to this matter, feel free to contact our office.

David C. Hvinden

Geophysical Regulation Supervisor

DCH/dh enc.

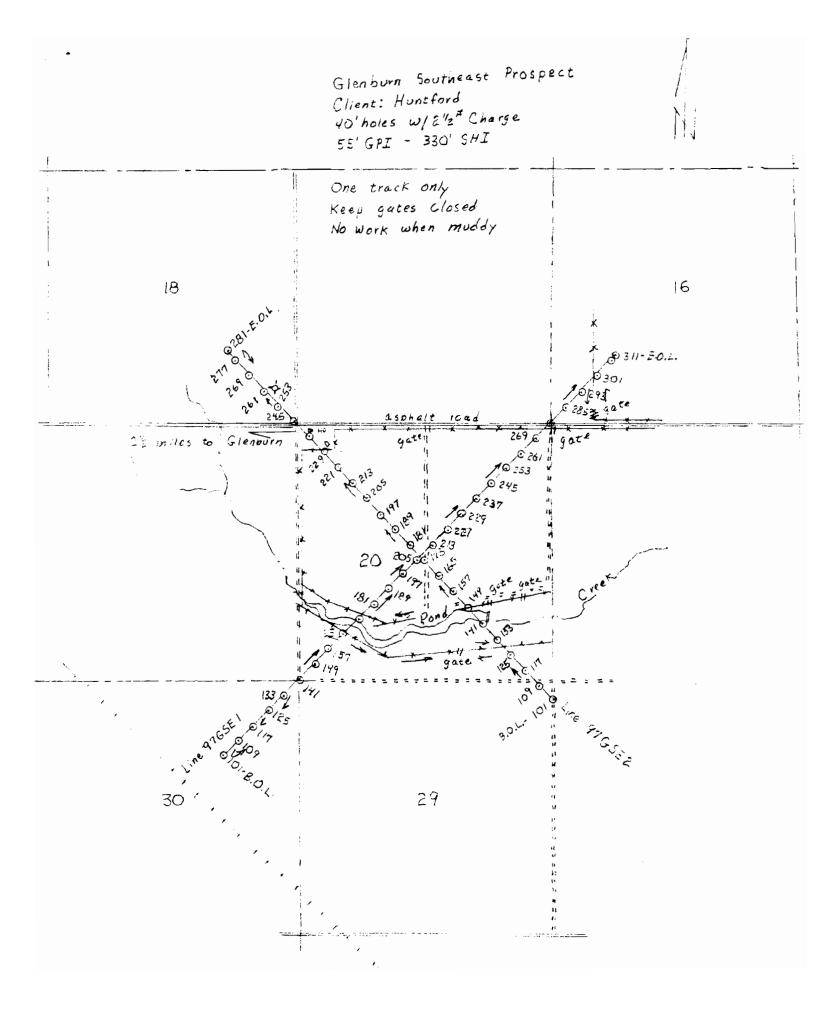


	CHARLES THE STATE OF THE STATE		
PERMIT NO.: 97-0016	Control of the contro		
THAT HAVE OPERATIONS	*NON-EXPLOSIVE OPERATIONS		
40 ft 2 1/2			
SECTION 1			
GEOPHYSICAL CONTRACTOR:	-		
Reliable Exploration INC.  PROJECT NAME AND NUMBER:	- COUNTY (C)		
PROJECT NAME AND NUMBER: Huntford Resources - (denbin East Prospect 197-68E)	COUNTY(S): Renuille County RANGE(S):		
TOWNSHIP(S):	RANGE(S):		
I 158 N	81 W		
PERMITTED BY: Gary Hurley			
DATE COMMENCED:	DATE COMPLETED:		
12-08-97	12-09-97		
SECTION 2			
FIRST S.P. #:	LAST S.P. #:		
1-1 101 1-2 101	L-1 5/1 L-2 281		
LOADED HOLES (UNDETONATED SHOT POINTS)			
S.P. #'s:			
CHARGE SIZE::			
DEPTH:			
REASONS HOLES WERE NOT SHOT:			
SECTION 3			
FLOWING HOLES None S.P.#'s			
PROCEDURE FOR PLUGGING FLOWING HOLES: None			
<del></del>			
Include a 7.5 primate 1966 to a second	erated post-plot facsimile of the approximate scale displaying each individua		

shot hole, SP #, line #, and legal location.

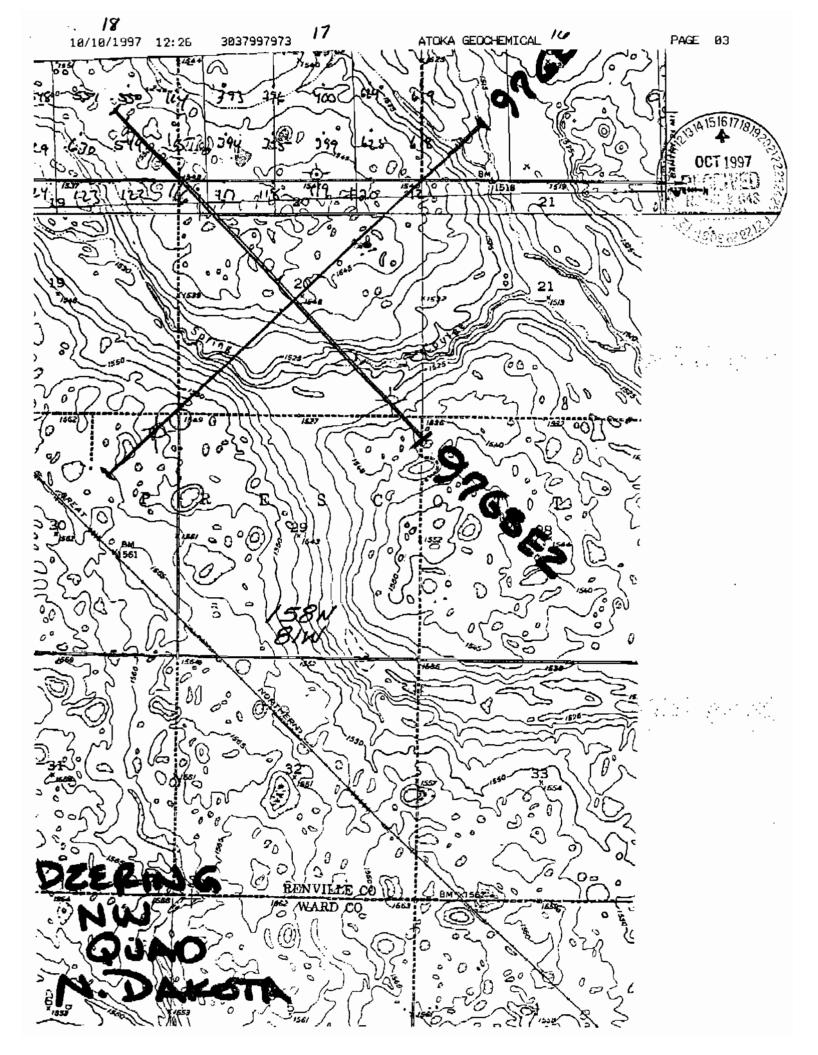
<sup>\*</sup>Non-Explosive Operations - Complete Section 1 and Affidavit.

AFFIDAVIT OF COMPLETION (GEOPHYSICAL CONTRACTOR)
STATE OF NORTH DAKOTA. )
COUNTY OF Jellowstone )
Before me, <u>Macybeth Burnhy</u> , a Notary Public in and for the said County and State, this day personally appeared <u>Allen Rein</u> who being first duly sworn, deposes and says that (s)he is employed by
Reliable Exploration Tuc., that (s)he has read North Dakota Century Code Section 38-08.1, that the foregoing seismic project has been completed in accordance with North Dakota Administrative Code Rule 43-02-12 and that the statements on the reverse side of this document are true.
Geophysical Contractor Representative
Subscribed in my presence and sworn before me this 1th day of JANUARY, 98.
Notary Public Mary feth Bar by
My Commission Expires 4-15-00



OIL AND GAS DIVISION 600 E BOULEVARD AVE BISMARCX, ND 58505

RELIABLE EXPL	WATION, INC. 868 P	Parkway Tane Billings,	
1) a. Company - Address Allen Rein. !	President (406) 259-	-1860 FAX (406) 259-858	9 03A15161718193
Contact, Telephone, Far			(2)
Amwest Surety Co	\$50,000.00	1140460	OCT 1997
Surecy Company	Bond Amount	Bond Number	The Marie Constant
Dave Bohe I	rilling 715 - 4th St	SE Minot, ND 58701	(701) 838-1640 (CAS)
) a. Subcontractor(s), A	ddress. Telaphona		
b. Subcontractor(s), A	ddress, Telephone		
e. Supcontractor(s), A	-		
Doug Wick ( ) Party Hanager, Address,		Box 741 Sidney, Mr 592	<u>70 (406) 482–4092</u>
,	<del>-</del>		
HUNITURD RE		-1,2 GLENBRN EAST PROSPE	XII
•			I <sub>4</sub>
Shot Hole -  Exploration Hethod (Sho	t hole, Non-Explosive, 2D, 3D)		
, —, — — — — — — — — — — — — — — — — —			
Approx. Date Work Will:	Start	Approx. Date Work	Completion
MUST NOTIFY THE CO	MMISSION AT LEAST 24 HOUR	S IN ADVANCE OF COMMENCEMENT	OF DRILL/PLUG OPERATIONS
Location of Proposed Pro	)jest		
	enville County, North I		
Section(s), Township(s)	<del></del> -	8.2021,29,30 T 158 N	
	Sac.		
	Sac.		R
	Sec.		
Size of Hola Amount of C	Arge Depth   Shots Per Mile   Numb	ber of Miles   Identifying Mar	ks Used on Non-metalic Plug
	(sq.mi.)	(aq.mi.) Geophysical ID a. Plug	ger ID b. Plugger ID c. Plugger ID
4 3/4 $2\frac{1}{2}$ #	40 ft 16/mile	4.0 REL REL	
- D			
a. Proposed hole drill:	ing and plugging procedure.		
) Enclose a Map with propo	osed line on it-		
	1		
CKTED	fidual	TITE Vice President	DATE 10/13/97
,			
his space for State office		CONTINUE ON O	OF ADDRESS YE ARE
are spine for state office	use,	CONDITIONS	OF APPROVAL IF ANY:
A1 001	m 11 07	}	
THET NO. 97-0016	DATE 10-16-77		
PROVAL DATE ORIGINA	AL SIGNED BY 10/16/9	7	
DAVID	C HVINDEN	<del>′</del>	
PROVED BY UNVIV	kegulanog hiperifectuisor		
, · ·	D' -[][ ' ] \	7	
Approvals sent Z	enulle //6/1997	r	



### NORTH DAKOTA INDUSTRIAL COMMISSION

# OIL AND GAS DIVISION

Wesley D. Norton

F.E.Wilborn ASSISTANT DIRECTOR

October 16, 1997

The Honorable Susan A. Ritter Renville County Auditor P.O. Box 68 Mohall, ND 58761

> RE: Geophysical Exploration Permit #97-0016

Dear Ms. Ritter:

Pursuant to Section 38-08.1-04.2 of the North Dakota Century Code, please be advised that Reliable Exploration Inc. was issued the above captioned permit on October 16, 1997 and will remain in effect for a period of one year.

Should you have any question, please confact our office.

David C. Hvinden

Sincerely,

Geophysical Regulation Supervisor

DCH/dh