<u>IL AND GAS DIVISIO</u>

Wesley D. Norton DIRECTOR F.E.Wilborn ASSISTANT DIRECTOR

March 12, 1998

Mr. Gary Huggett Tumbleweed Drilling & Hole Plugging, Inc. 10120 11th Ave. SE Minot, ND 58701-2440

RE: Seismic Hole Plugging Reports Arete Prospect - Reliable ND Permit No. 97-0012

> Seismic Hole Plugging Reports Glenburn East - Reliable ND Permit No. 97-0016

Seismic Hole Plugging Reports Souris River - Reliable ND Permit No. 97-0014

Seismic Hole Plugging Reports White Earth 2D - Venture ND Permit No. 97-0021

Dear Gary:

Our records indicate that your company was a plugging contractor for the above captioned program. Please be advised that pursuant to North Dakota Administrative Code Section 43-02-12-06 any person plugging seismic holes must submit a plugging report and affidavit detailing the plugging of each seismic shot hole.

For your convenience we have enclosed a seismic hole plugging affidavit to attach to the requested reports to date.

Should you have any questions with regard to this matter, feel free to contact our office.

David C. Hvinden Geophysical Regulation Supervisor

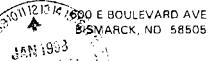
DCH/dh enc.

PERMIT NUMBER: 77-0019	
AFFIDAVIT OF PLUGGING (HOLE PLUGGER)	
TATE OF NORTH DAKOTA)	
OUNTY OF)	
efore me, Marily n. Q. Beyer, a Notary Public in and for the sa	id
county and State, this day personally appeared <u>Plany of Kingert</u>	_
	by
Tumbleword Unilling, that (s)he has read North Dako	ta
entury Code Section 38-08.1 and that the foregoing seismic project has been plugged	in
ccordance with North Dakota Administrative Code Rule 43-02-12 and that the statements	on
ne attached documents are true.	
Hole Plugger Representative	-
ubscribed in my presence and sworn before me this 25 day of March, 1999	<u>(</u> ,
Notary Public Marily N. D. Beyer	
MARILYN I. BEYER Notary Public, Ward County, NJ Iy Commission Expires <u>My Commission Expires Nov. 21, 2001</u>	

annul



SEISMIC COMPLETION REPORT INDUSTRIAL COMMISSION OF NORTH DAKOTA OIL AND GAS DIVISION SFN 51456 (11-97)



.۱ Ļ ζ

ζ,

2

PERMIT NO .: 97-0014

1 · /			
SHOT HOLE OPERAT	HO- CI	10#	*NON-EXPLOSIVE OPERATIONS

SECTION 1

GEOPHYSICAL CONTRACTOR:	
Reliable Exploration The.	COUNTY(S):
Chauver - Souris River Prospect	Renville County
TOWNSHIP(S):	RANGE(S):
	R 85, 86 W
Gary Hurley	
DATE COMMENCED:	DATE COMPLETED:
/ <i>d = # 1/</i>	

SECTION 2

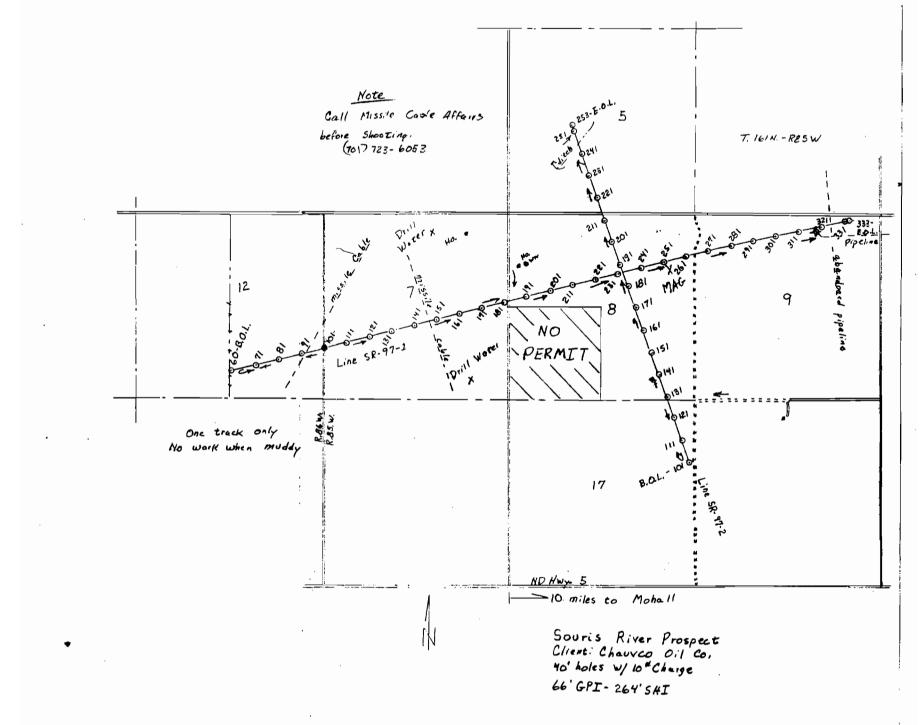
FIRST S.P. #:			LAST S.P. #:	333				
LOADED HOLES (UNDETONAT	'ED SHOT POINTS)							
S.P. #'s:								
CHARGE SIZE::								
DEPTH:								
REASONS HOLES WERE NOT SHOT: NONC								

SECTION 3

DWING HOLES NUNC	
ude a 7.5 minute USGS topographic quadrangle map or a computer generated post-plot facsimile of the approximate scale displaying each indi- t hole, <u>SP #, line #, and legal location.</u>	vidual

*Non-Explosive Operations - Complete Section 1 and Affidavit.

AFFIDAVIT OF COMPLETION (GEOPHYSICAL CONTRACTOR)
montono STATE OF NORTH DAKOTA)
COUNTY OF <u>yellowstone</u>)
Before me, <u>Manybeth Barnby</u> , a Notary Public in and for the said County and State, this day personally appeared <u>Allen Rein</u> who being first duly sworn, deposes and says that (s)he is employed by
Reliable Exploration TNC., that (s)he has read North Dakota Century Code Section 38-08.1, that the foregoing seismic project has been completed in accordance with North Dakota Administrative Code Rule 43-02-12 and that the statements on the reverse side of this document are true.
<u>Geophysical Contractor Representative</u> Subscribed in my presence and sworn before me this <u>774</u> day of <u>TANUARY</u> , <u>98</u> .
Notary Public Mary Bith Jarnley
My Commission Expires <u>4-15 · 06</u>



.

<u>IL AND GAS DIVISION</u>

Lynn D. Helms DIRECTOR

http://explorer.ndic.state.nd.us

F.E. Wilborn ASSISTANT DIRECTOR

October 16, 1998

Ms. Betsy Barnby Reliable Exploration Inc. 868 Parkway Lane Billings, MT 59101

RE: Post Plot Maps

Dear Betsy:

In reviewing our files for the seismic program listed below, our records indicate that you submitted a post plot map displaying the approximate location of the shot line and hole locations.

In an effort to further identify the location of each individual shot hole, we are requesting a map displaying the exact location of the shot holes or a computer file from the survey company identifying the coordinates.

Should you have any questions regarding this matter, fccl free to contact our office.

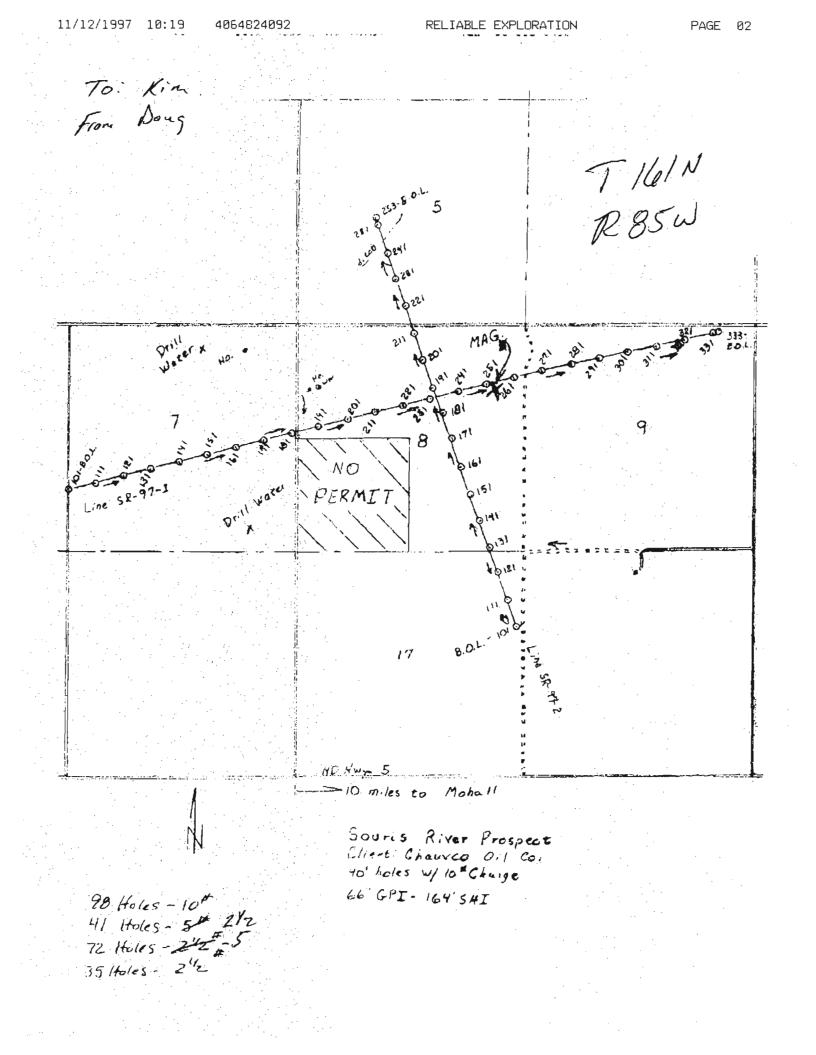
icere

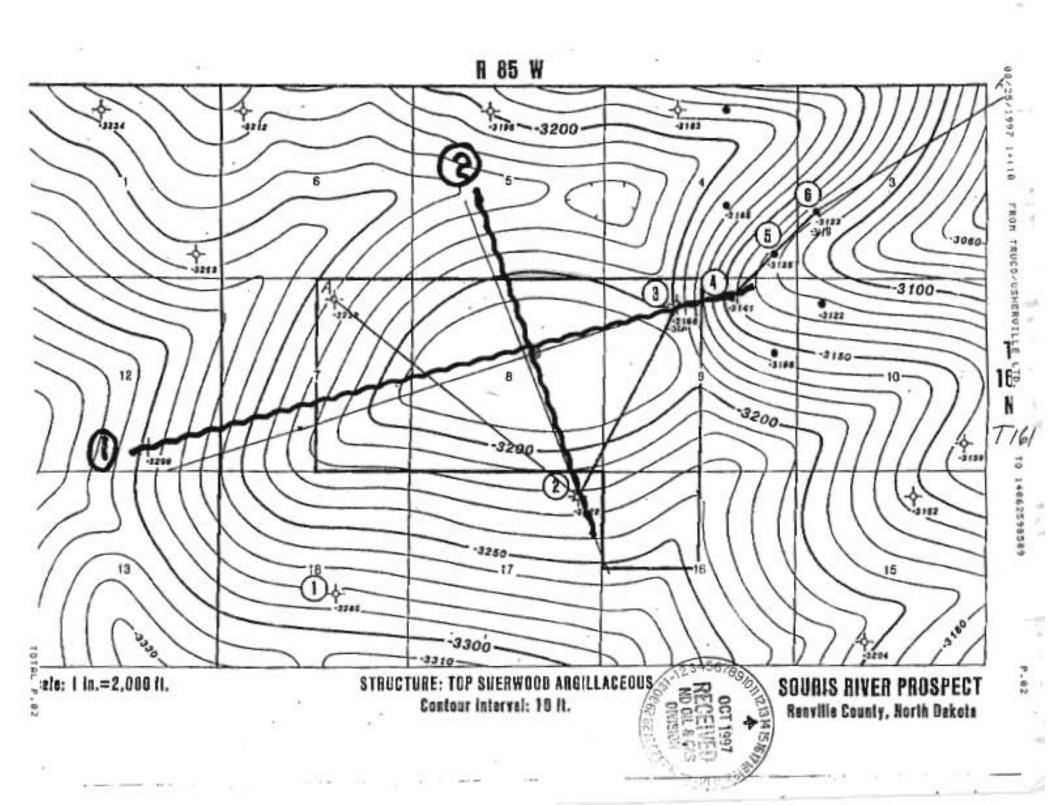
David C. Hvinden Geophysical Regulation Supervisor

DCH/dh

Brite Prospect BRT-97-1 Mohave North American-Arete Prospect Chauvco-Souris River Prospect Huntford-Wolverine 97 WLV-1 Huntford-Glenburn East 97-GBE-1,2, Fortson-Sherman Deep ND Permit #97-0005 ND Permit #97-0012 ND Permit #97-0014 ND Permit #97-0015 ND Permit #97-0016 ND Permit #97-0028

APPLICATION FOR PERMIT TO ENG/ INDUSTRIAL COMMISSION OF NORTH FORM G-1 SFN()		PLORATION	DIL AND GAS DIVISION 600 E Boulevard Av Bismarck, ND 58509
BELIABLE EXPLORATION,	TNC 868 Parkwa	av Lane Billings. M	T 59101 321314 157617
1) a. Company - Address			
Allen Rein, President	(406) 259–1860	FAX (406) 259-8589	OCT 1997
Contact, Telephone, Fax			ST RECEIVER
Anwest Surety Co	<u>\$50,000.00</u> Bond Amount	1140460 Bond Number	NO ALL SI CAUS G
Surecy Company			District States
Dave <u>Bohe Drilling &</u> 2) A. Subcontractor(5), Address, Tele	<u>Plugging 7.15 – 4th</u> aphone	<u>1 SE_Minot, ND_58701</u>	<u>(701) 838–1640</u>
b. Subcontractor(s), Address, Tele	spbone		
c. Subcontractor(s), Address, Tal	ерьода		
Paul Calonge or Douglas B) Party Manager, Address, Telephone	Wick P.O. Box 74	1 <u>Sidney, Mr 59270</u>	(406) 482-4092
CHAUVOO - SOURIS RIVER	PROSPECT		·
Shot Hole - 2D			ł
) Exploration Method (Shot hole, Non-	Explosive, 2D, 3D)		
Approx. Date Work Will Start		Approx. Date Work (Completion
		I	
County(s) <u>Renville Count</u> Section(s), Township(s) & Range(s)	Sec. <u>5,7,8,9,17</u> Sec. <u>12</u>		
	-	_	
	50C	²	
			A
) Size of Hole Amount of Charge Depth	· · · · · · · · · · · · · · · · · · ·		s Used on Non-metalic Plug
4 2/4 1 104 40 4	(\$q.mi.) (5q.mi		er ID b. Plugger ID c. Plugger ID
<u>4 3/4 10# 40 f</u>	t 19.9/mi 5.5 m	ui REL REL	ii
) a. Proposed hole drilling and plug) Enclose a Map with proposed Line on			
ICNED Ollen Reen	m	resident	DATE 10/10/97
This space for State office use)		CONDITIONS O	F APPROVAL IF ANY:
PPROVED BY Ward Capture 19, Geophysical Regulati	on Supervisor		
Approvals sent Kennelle	1997	,i	





<u>IL AND GAS DIVISIO</u>

Wesley D. Notion DIRECTOR F.E.Wilborn ASSISTANT DIRECTOR

4

October 14, 1997

Allen Rein Reliable Exploration, Inc. 868 Parkway Lane Billings, MT 59101

RE: GEOPHYSICAL EXPLORATION PERMIT CHAUVCO-SOURIS RIVER PROSPECT

Dear Mr. Rein:

This letter will verify the approval of the above-captioned Geophysical Permit effective October 14, 1997.

Please feel free to contact Mr. David Hvinden, Geophysical Regulation Supervisor if you should have any questions.

Sincerely,

ang Marge Rixen

Legal Assistant

/mr

Enc.

IL AND GAS DIVISIO

Westey D. Norton DIRECTOR F.E.Wilborn ASSISTANT DIRECTOR

•.

October 14, 1997

The Honorable Susan A. Ritter Renville County Auditor P.O. Box 68 Mohall, ND 58761

> RE: Geophysical Exploration Permit #97-0014

Dear Ms. Ritter:

Pursuant to Section 38-08.1-04.2 of the North Dakota Century Code, please be advised that Reliable Exploration Inc. was issued the above captioned permit on October 14, 1997 and will remain in effect for a period of one year.

Should you have any question, please confact our office.

Sincerely.

Bavid C. Hvinden Geophysical Regulation Supervisor

DCH/dh