OIL AND GAS DIVISION

Lynn D. Helms DIRECTOR

http://explorer.ndic.state.nd.us

F.E. Wilborn
ASSISTANT DIRECTOR

October 16, 1998



Ms. Betsy Barnby Reliable Exploration Inc. 868 Parkway Lanc Billings, MT 59101

RE: Post Plot Maps

Dear Betsy:

In reviewing our files for the seismic program listed below, our records indicate that you submitted a post plot map displaying the approximate location of the shot line and hole locations.

In an effort to further identify the location of each individual shot hole, we are requesting a map displaying the exact location of the shot holes or a computer file from the survey company identifying the coordinates.

Should you have any questions regarding this matter, feel free to contact our office.

David C. Hvinden

Geophysical Regulation Supervisor

DCH/dh

Brite Prospect BRT-97-1 Mohave North American-Arete Prospect Chauvco-Souris River Prospect Huntford-Wolverine 97 WLV-1 Huntford-Glenburn East 97-GBE-1,2, Fortson-Sherman Deep ND Permit #97-0005

ND Permit #97-0012

ND Permit #97-0014

ND Permit #97-0015

ND Permit #97-0016

ND Permit #97-0028-

PERMIT NUMBER: 97-000

AFR 1998

AFFIDAVIT OF PLUGGING (HOLE PLUGGER)

Montang State of North Dakota)
COUNTY OF Richland
Before me, Oughs A. Jang, a Notary Public in and for the said County and State, this day personally appeared Wayne Sulanson
who being first duly sworn, deposes and says that (s)he is employed by
Swenson Dilling, Inc., , that (s)he has read North Dakota
Century Code Section 38-08.1 and that the foregoing seismic project has been plugged in
accordance with North Dakota Administrative Code Rule 43-02-12 and that the statements on
the attached documents are true.
Hole Plugger Representative
Subscribed in my presence and sworn before me this 8th day of April , 98.
Notary Public August Ang
MOTARY PUBLIC for the State of Montana
My librarianion Explica April 19, 19
My Commission Expires 4-19-99

OIL AND GAS DIVISION

Wesley D Norian DIRECTOR F.E.Wilborn
ASSISTANT DIRECTOR

March 12, 1998

Mr. Dennis Swenson Swenson Drilling Inc. P.O. Box 693 Sidney, MT 59270

RE: Seismic Hole Plugging Reports
Brite Prospect - Reliable
ND Permit No. 97-0005

Dear Mr. Swenson:

Our records indicate that your company was the plugging contractor for the above captioned program. Please be advised that pursuant to North Dakota Administrative Code Section 43-02-12-06 any person plugging seismic holes must submit a plugging report and affidavit detailing the plugging of each seismic shot hole.

For your convenience we have enclosed some seismic hole plugging reports for use on subsequent jobs and also some affidavits to attach to the requested reports to date.

Should you have any questions with regard to this matter, feel free to contact our office.

Sincerely.

David C. Hvinden

Geophysical Regulation Supervisor

DCH/dh enc.

OIL AND GAS DIVISION

Westey D. Norton DIRECTOR F.E.Wilborn ASSISTANT DIRECTOR

February 11, 1998

Mr. Dennis Swenson Swenson Drilling Inc. P.O. Box 693 Sidney, MT 59270

> RE: Seismic Hole Plugging Reports Brite Prospect BRT-97-1 ND Permit No. 97-0005

Dear Mr. Swenson:

Our records indicate that your company was the plugging contractor for the above captioned program. Please be advised that pursuant to North Dakota Administrative Code Section 43-02-12-06 any person plugging seismic holes must submit a plugging report and affidavit detailing the plugging of each seismic shot hole.

For your convenience we have enclosed some seismic hole plugging reports for use on subsequent jobs and also some affidavits to attach to the requested reports to date.

Should you have any questions with regard to this matter, feel free to contact our office.

Since yely,

David C. Hvinden

Geophysical Regulation Supervisor

DCH/dh enc.





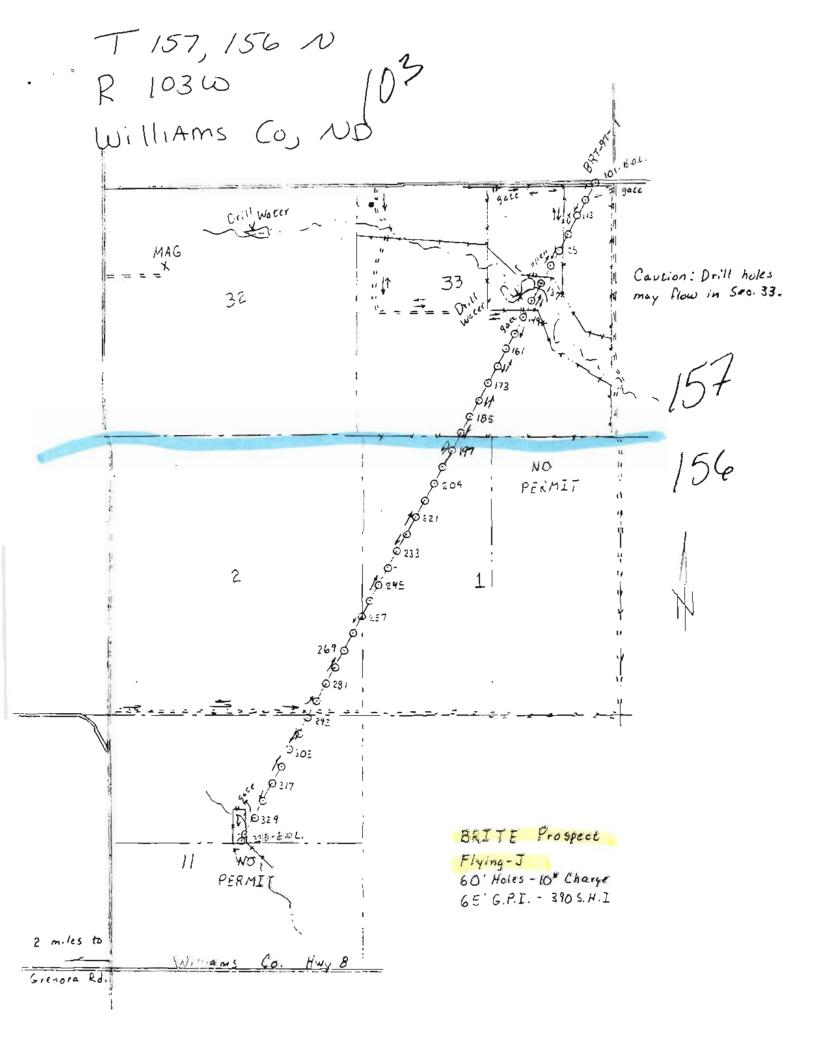
								() () ()				
PERMIT NO.:	7-000)5						<u></u>			7	
SHOT HOLE OPERATIONS: 60 ft 10					*NON-EXPLOSIVE OPERATIONS:							
SECTION 1		<u> </u>	, (2									
EOPHYSICAL C	ONTRACTOR	.:					_					
Reliab	e Exp	ploration	1	NC.	<u>- </u>							
Reliable Exploration INC. PROJECT NAME AND NUMBER: Brite Prospect BRT-97-1(Flying J)				()	county(s):							
OWNSHIP(S):				1121123		RANGE(S):						
PERMITTED BY:	156,1	57 N						3W				
	Gary	Hurley										
DATE COMMENC	ED:	2-97				DATE C	OMPLETED:	117-	97			
SECTION 2												
FIRST S.P. #:	01					LAST S.P. #: 338						
LOADED HOLES		TED SHOT I	POINTS	_				<u> </u>				
S.P. #'s:	323	329										
HARGE SIZE::												+
EPTH:	_											 -
REASONS HOLES	INFOR NO.											
SECTION 3												
FLOWING HOLE S.P.#'s	SNONC											
PROCEDURE FO	PR PLUGGIN	IG FLOWIN	IG HOLE	S: NONC			_					
									_			

Include a 7.5 minute USGS topographic quadrangle map or a computer generated post-plot facsimile of the approximate scale displaying each individual

shot hole, SP #_line #, and legal location.

^{*}Non-Explosive Operations - Complete Section 1 and Affidavit.

AFFIDAVIT OF COMPLETION (GEOPHYSICAL CONTRACTOR)
STATE OF NORTH DAKOTA)
COUNTY OF yellowstone)
Before me, Mary beth Barnby, a Notary Public in and for the said County and State, this day personally appeared Rein who
being first duly sworn, deposes and says that (s)he is employed by
Reliable Exploration Inc. , that (s)he has read North Dakota
Century Code Section 38-08.1, that the foregoing seismic project has been completed in
accordance with North Dakota Administrative Code Rule 43-02-12 and that the statements or
the reverse side of this document are true.
allen Rom
Geophysical Contractor Representative
Subscribed in my presence and sworn before me this 1th day of JANUARY, 98
Notary Public Mary Leta Guruby
My Commission Expires 4-15-00



Source Points

Point No.	Offset	Comment
102		101-B.O.L. (on road Shoulder)
107		
13		
119		121. N.S fence
125		
		North of Creek
143	•	North of fence-gase 100' West
149		
<u> </u>		
161		
167		-
179		
18,5		
		193 - fence
197		
203		
209		
215		
221		
227		
233		
239		
245		
<u> 25(</u>		
257		
263		· · · · · · · · · · · · · · · · · · ·
269		· · · · · · · · · · · · · · · · · · ·
27.5		
281		
<u> </u>		
293	<u></u>	<u></u>
299		**************************************
305		·.
311		
317		16 line
323	·.	
329	-	
335		Fast of fence
73 8		E.O.L.

OIL AND GAS DIVISION

Wesley D. Norton DIRECTOR

F.E.Witborn ASSISTANT DIRECTOR

August 20, 1997

The Honorable Beth Innis Williams County Auditor P.O. Box 2047 Williston, ND 58802

> RE: Geophysical Exploration Permit #97-0005

Dear Ms. Innis:

Pursuant to Section 38-08.1-04.2 of the North Dakota Century Code, please be advised that Reliable Exploration Inc. was issued the above captioned permit on August 18, 1997 and will remain in effect for a period of one year.

Should you have any question, please contact our office.

Mult.

David C. Hvinden

Geophysical Regulation Supervisor

DCII/dh

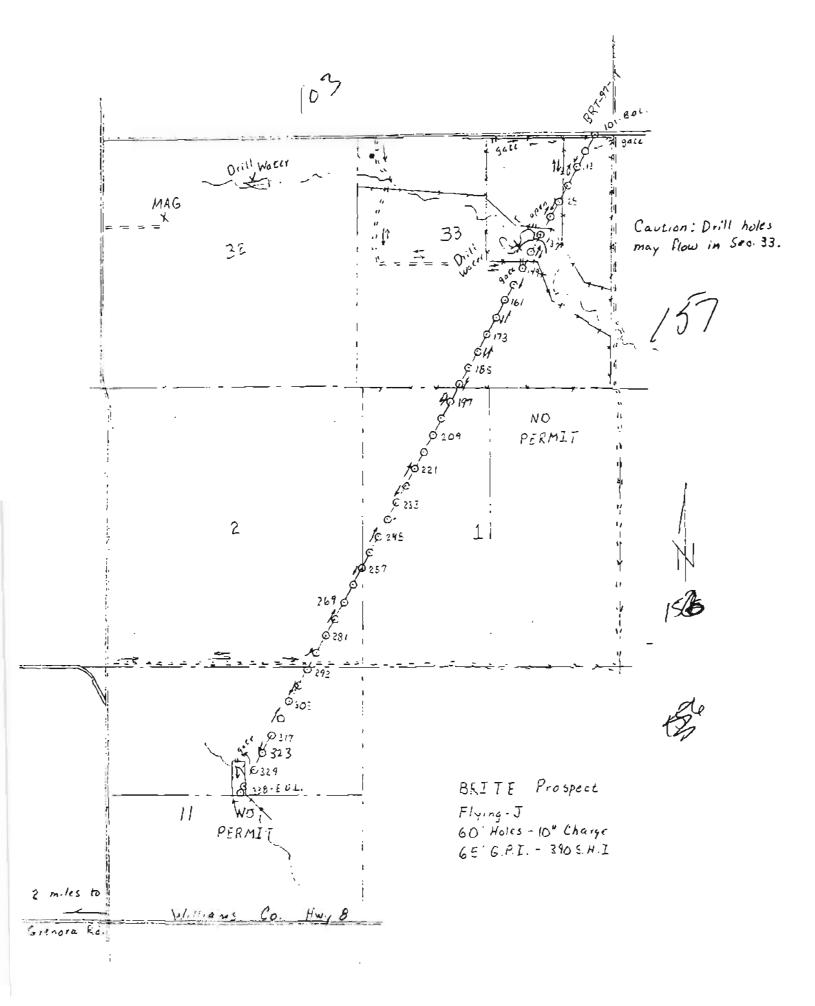
WILLIAMS COUNTY GEOPHYSICAL EXPLORATION PERMIT,

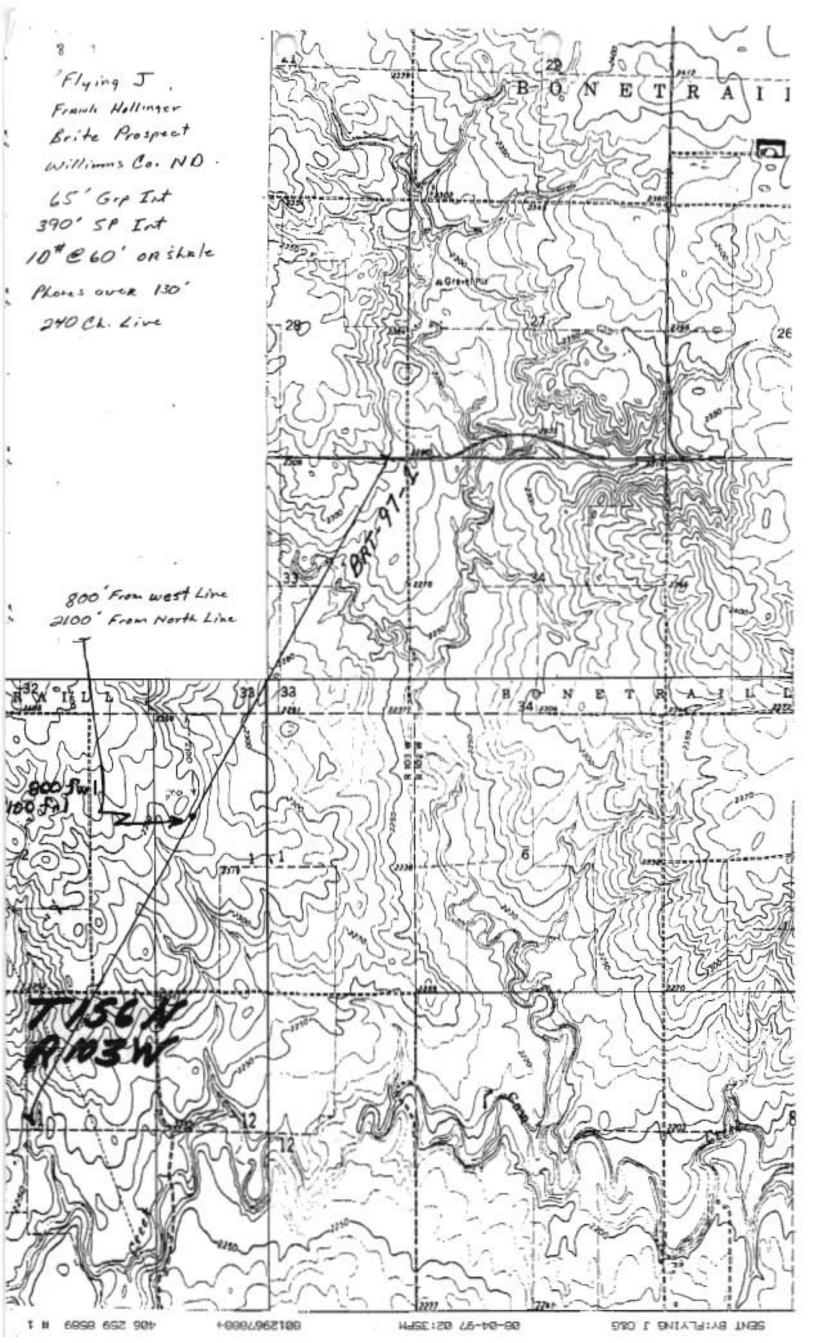


133

Williams County Auditor

		,			Fee Receiv	red
Name of Authorized Ag	ent	<u> </u>	4 2 <u>8</u>			
Company Name	<u> </u>	<u> </u>				
Address	<u> </u>	H. Jay				<u>.</u>
<u> </u>	. /		<u> </u>	1 /3	1	
Phone	grand and the second of the se			•	*•	· · · · ·
Notice of intention to	o engage in ge	ophysical ex	xploration	has been o	luly filed, num	ber
A surety bond in the above named company		\$	<i>I</i>	Bond No	\$\$ x	, has been filed by the
Address	i .		e e e	1 (1) (1) 2 (1) (1)		
	v Seens e	. *				
Dated this	d	lay of	Total Property		<u>9 / 7</u> .	
(SEAL)	AMS COUNTY CEAL OUNTY F NORTH OFF				* ye · →de	*** Applications to the
Soth m. Ami	F NORTH OF					2





Wesley D. Norton DIRECTOR

F.E.Wilborn ASSISTANT DIRECTOR

August 20 ,1997

Allen Rein Reliable Exploration, Inc. 868 Parkway Lane Billings, MT 59101

GEOPHYSICAL EXPLORATION PERMIT NO. 97-0005 RE:

BRITE PROSPECT BRT-97-1

Dear Mr. Rein:

This letter will verify the approval of the above-captioned Geophysical Permit effective August 18, 1997.

Please feel free to contact Mr. David Hvinden, Geophysical Regulation Supervisor if you should have any questions.

Sincerely,

Marge Rixen

Legal Assistant

/mr

Enc.