

Rules & Regulations

Policies & Guidance

Hearing Dockets

Active Drilling Rigs

Daily Activity Reports

Information Center

Confidential Well List

General Statistics

Well Search

Gathering Pipeline

GIS Map Server


Basic Services

Premium Services

Related Links

FAQ & Web Help

Bakken and Three



Basic Services (\$50/year) Premium Services (\$175/year)

Industrial Commission Approves Rules

NorthSTAR - North Dakota Statewide Tracking and Reporting System Information

Approved Amended Oil Conditioning Order No. 29398

Commission Guidance on Oil Conditioning effective 01-18-2019

Commission Guidance on Gas Capture effective 11-20-2018

The Oil and Gas Division regulates the drilling and production of oil and gas in North Dakota. Our mission is to encourage and promote the development, production, and utilization of oil and gas in the state in such a manner as will prevent waste, maximize economic recovery, and fully protect the correlative rights of all owners to the end that the landowners, the royalty owners, the producers, and the general public realize the greatest possible good from these vital natural resources.



Adobe Acrobat Reader is required to view some content on this web site.



Flash Player is required to view some content on this web site.



This web site was developed in cooperation with the Ground Water Protection Council (GWPC) and the Department of Energy (DOE) using the Risk Based Data Management System (RBDMS). RBDMS is a winner of a DOE Energy 100 Award.

Phone: (701) 328-8020 600 East Boulevard Ave Dept 405 Bismarck, ND 58505-0840

General Shipping


NDIC Oil and Gas Division Bismarck, ND 58503-5512

Core and Samples Shipping

Grand Forks, ND 58202



Basic Services - \$50/year



Well Data

This section contains a complete index of all wells permitted in North Dakota in a Microsoft Excel spreadsheet saved with Zip compression. The scout ticket data contains basic well information, log tops, completion data, initial production tests, cumulative production and injection volumes, and drill stem test recoveries. The well files are scanned into Adobe PDF documents that include all forms, letters, geological reports, drill stem test reports, core analysis reports, and other miscellaneous information. All well files are available, except for confidential wells or confidential information.

Production and Injection Volumes

Production and injection histories are available on a well, unit or field-pool basis.
 They are displayed in a table format with the most current data displayed at the top of the table.

How to Subscribe

Sign Up Form

Field Orders and Case Files

Order & Case Index

Search Orders

Get Order By No

Get Case By No

Interactive Map Tools

GIS Map Server

Well Data

Well Index & Downloads

Well Search

Scout Ticket Data

Well Files

Digital & Image Logs

Core Search

Production & Injection Volumes

Field Production

Unit Production

Well Production

Well Injection

State Production

Stripper Well Assistant

Gas Plant Volumes

Unitization

Unitization Stats

Premium Services - \$175/year

- Field Orders, Case Files, and Hearing Audio Files
 - Complete index for all Commission orders and their associated case files. The index contains the order number, case number, date signed and a brief description of the order contents. Scanned case files with exhibits are available in Adobe PDF format. New case files will be available 15 to 30 days after the hearing. Hearing audio recordings are available for most cases.

Well Data

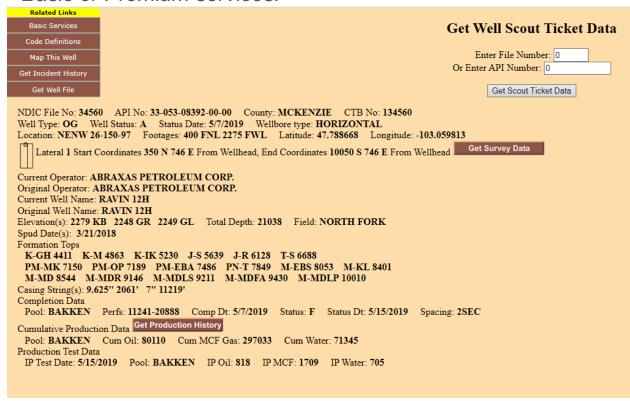
- This section contains a complete index of all wells permitted in North Dakota in a Microsoft Excel spreadsheet saved with Zip compression. The scout ticket data contains basic well information, log tops, completion data, initial production tests, cumulative production and injection volumes, well performance curves, drill stem test recoveries, core and thin section photographs, and cores and samples available at the NDGS Core Library in Grand Forks, ND. The well files are scanned into Adobe PDF documents that include all forms, letters, geological reports, drill stem test reports, core analysis reports, and other miscellaneous information. All well files are available, except for confidential wells or confidential information. Our entire log inventory has been scanned into TIFF image format. More than 100,600 digital and image logs are available for over 18,650 wells.
- Production and Injection Volumes
 - Production and injection histories are available on a well, unit or field-pool basis. They are displayed in a table format with the most current data displayed at the top of the table. You may also view a performance curve of a well, unit or field. Production and injection numbers for confidential wells are not included. The stripper well assistant is a tool that you can use to determine if wells or units may qualify as a stripper well property.

Unitization

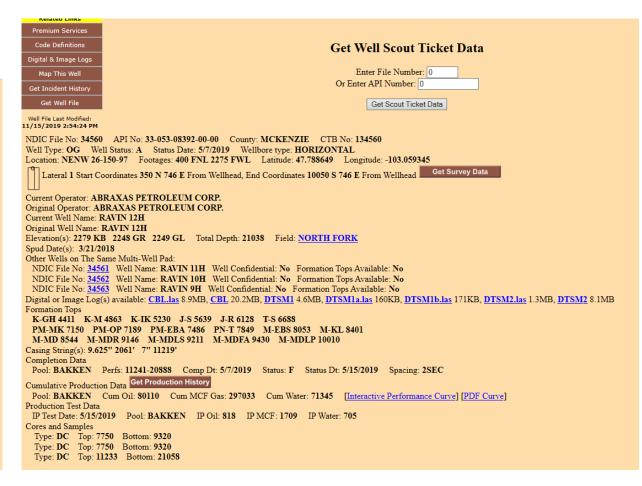
This shows various statistics about all of the units that have been formed in North Dakota. This is a good place to start for operators looking to form a new unit.

Scout Ticket Data

Information will vary if you are looking at the Scout Ticket in Basic or Premium services.



Scout Ticket Data (Basic)



Scout Ticket Data (Premium)

- Field: Links to Orders and Cases in field
- Other Wells: Shows wells also located on wellpad
- Digital Logs available
- Interactive Performance/Decline Curve
- Listing of any Core Samples Available

Related Links Premium Services Scout Ticket Data Digital & Image Logs Field Production Map This Well Get Well File

Get Well Production History Data



Enter File Number:

Get Monthly Production Data

NDIC File No: 34560 API No: 33-053-08392-00-00 CTB No: 134560

Well Type: OG Well Status: A Status Date: 5/7/2019 Wellbore type: Horizontal

Location: NENW 26-150-97 Footages: 400 FNL 2275 FWL Latitude: 47.788649 Longitude: -103.059345

Current Operator: ABRAXAS PETROLEUM CORP.

Current Well Name: RAVIN 12H

Elevation(s): 2279 KB 2248 GR 2249 GL Total Depth: 21038 Field: NORTH FORK

Spud Date(s): 3/21/2018

Casing String(s): 9.625" 2061' 7" 11219'

Completion Data

Pool: BAKKEN Perfs: 11241-20888 Comp: 5/7/2019 Status: F Date: 5/15/2019 Spacing: 2SEC

Cumulative Production Data

Pool: BAKKEN Cum Oil: 80110 Cum MCF Gas: 297033 Cum Water: 71345 [Interactive Performance Curve] [PDF Curve]

Production Test Data

IP Test Date: 5/15/2019 Pool: BAKKEN IP Oil: 818 IP MCF: 1709 IP Water: 705

Monthly Production Data

Pool	Date	Days	BBLS Oil	Runs	BBLS Water	MCF Prod	MCF Sold	Vent/Flare
BAKKEN	10-2019	31	9897	9987	9699	56432	31953	24169
BAKKEN	9-2019	30	10653	10580	9541	48439	34355	13784
BAKKEN	8-2019	30	10071	9824	9643	31460	29766	1394
BAKKEN	7-2019	27	13788	14285	12547	57804	20487	37047
BAKKEN	6-2019	30	19018	19042	15611	63239	28092	34847
BAKKEN	5-2019	25	16683	16038	14304	39659	31203	8206
BAKKEN	4-2019	0	0	0	0	0	0	0
BAKKEN	3-2019	0	0	0	0	0	0	0
BAKKEN	2-2019	0	0	0	0	0	0	0
BAKKEN	1-2019	0	0	0	0	0	0	0
BAKKEN	12-2018	0	0	0	0	0	0	0
BAKKEN	11-2018	0	0	0	0	0	0	0

Well Production Sample (Basic and Premium)

Well Production indicates each month's production, runs (oil sold), water produced, MCF gas produced, MCF gas sold, and amount Vented/Flared (MCF).

Related Links

Premium Services

Well Index and Flat Files

Below is a list of files for download.

File Name:

LogTops.zip
LogTops Information.zip
Well Index.zip

File Size:

3.0 MB

1.0 MB

3.0 MB

Disclaimer: Neither the State of North Dakota, nor any agency, officer, or employee of the State of North Dakota warrants the accuracy or reliability of this product of the information may be incorrect or out of date. Any person or entity that relies on any information obtained from this product does so at his or her own risk.

[DMR Home] [Disclaimer] [Privacy] [Security] [Feedback]

Well Index (Basic) & Downloads (Premium)

- Well Index is an excel available both in Basic and Premium Services
- Log Top Downloads are available in Premium Services only

Related Links Premium Services									
Search Orders			NDIC Order and Case Index						
Get Order By No									
Get Case By No			Select Index: Latest Commission Orders						
Hearing	Audio								
				Order and Case Index for "Latest Commission Orders"					
Case No	Order No	Hearing Audio	Field Name	Name Order Summary					
				Order(s) Signed 12/20/2019					
28139 (3.5MB)	<u>30591</u>	N/A	RED ROCK	Cmgl CTB Red Rock-Sp SWNW 7-163-76, CTB #221921-01 Ballantyne					
28138 (3.4MB)	<u>30590</u>	N/A	NORTH SOURIS	Cmgl CTB North Souris-Sp NWSW 31-164-76, CTB #221951-01 Ballantyne					
28137 (3.4MB)	<u>30589</u>	N/A	NORTH SOURIS	Cmgl CTB North Souris-Sp SENE 3-163-77, CTB #2222257-01 Ballantyne					
28109 (4.6MB)	<u>30561</u>	N/A	ALKALI CREEK	Cmgl CTB Alkali Creek-B SWSE 35-155-94, CTB #220920-02 Hess					
27894 (4.1MB)	<u>30346</u>	N/A	ALKALI CREEK	Cmgl gas into VRU Alkali Creek-B CTB #230259-01; Cmgl CTB #230259-02 and #230259-03 Hess					
27830 (9.4MB)	30280	N/A	<u>CHATFIELD</u>	Unit Chatfield-Md roy and wkg int rat Eff 01-01-2020 Amd ICO 30279 (tract numbers)					
27385 (14.2MB)	<u>29829</u>	N/A	ALGER	Cmgl CTB Alger-B Lot 1, 2-155-92, CTB #235349-01 Hess					
27066 (6MB)	<u>29512</u>	N/A	<u>SANISH</u>	Cmgl CTB Sanish-B NWNW 3-154-92, CTB #218233-01, Whiting					
				Order(s) Signed 12/19/2019					
(4.2MB)	<u>30595</u>	N/A	BIG BEND	Cmgl gas into VRT Big Bend-B #232398-01, Slawon					
28142 (4.2MB)	<u>30594</u>	N/A	BIG BEND	Cmgl gas into VRT Big Bend-B #219368-01, Slawon					
27271 (15.5MB)	<u>29718</u>	N/A	PEMBROKE	Suspend or revoke Newfield permits Pembroke-B NDF #35857, 35858, and 35859 Continental Dism					
27270 (15.4MB)	<u>29717</u>	N/A	<u>PEMBROKE</u>	Suspend or revoke Newfield permits Pembroke-B NDF #35845, 35846, 35847 and 35848 Continental Dism					
				Order(s) Signed 12/17/2019					
(7.8MB)	<u>30584</u>	N/A	BEAR CREEK	Inject hydrocarbon fluid during a pilot injection project, 27 and 34-148-96 Bear Creek-B					
28125 (5.1MB)	<u>30577</u>	N/A	<u>TEMPLE</u>	Amd PS Temple-B Zn I (1280H-SU) II (6/1280H-SU) III (7/1280H-SU) IV (8/1280H-SU) V (2/2560H-NS-LL) VI (3/2560H-NS-LL)					
28124 (11MR)	<u>30576</u>	N/A	TEMPLE	Amd PS Temple-B Zn I (1280H-SU) II (6/1280H-SU) III (7/1280H-SU) IV (8/1280H-SU) V (2/2560H-NS-LL) VI (3/2560H-NS-LL)					

Order and Case Index (Premium)

- Search Order and Case files by field.
- Search for latest commission orders, administrative orders, general orders, drilling unit orders, pooling orders, Salt Water Disposal orders, Rules Changes, Complaint Orders, and Proration Orders.
- Available: Case Files with Exhibits, Order, Hearing Audio



Digital and Image Logs (Premium)

- Use the search functions to download any digital or image logs available.
- Can also access the Digital and Image logs from the Scout Ticket in Premium Services by well.

Related Links				
Premium Services				
Code Definitions				
Scout Ticket Data				
Well Files				
Digital & Image Logs				

Search for Cores and Samples in NDGS Core Library





Click on the "FileNo" for a well to see scout ticket data.

Core Type	Core Fmtn	Depth	Library Loc	File No	API No	Well Location	Original Operator	Original Well Name
LS	O-RR	9504-9515	19504	<u>14810</u>	3301100900	NWNE 6-129-101	LUFF EXPLORATION COMPANY	HILTON #B-6
LS	O-RR	9515-9560	19504	<u>14810</u>	3301100900	NWNE 6-129-101	LUFF EXPLORATION COMPANY	HILTON #B-6
LS	O-RR	9410-9470	24207	<u>14991</u> [<u>ViewCore</u>]	3301100914	NENW 7-129-101	LUFF EXPLORATION COMPANY	HANSEN #C-7
CS	O-RR	9410-9467	28403	<u>14991</u> [<u>ViewCore</u>]	3301100914	NENW 7-129-101	LUFF EXPLORATION COMPANY	HANSEN #C-7
WC	O-RR	9350-9355	13303	<u>5402</u>	3301100182	NENW 28-129-101	KENNETH LUFF, INC. & HANOVER PLANNING CO.	JETT #1-28
WC	O-RR	9357-9410	13303	<u>5402</u>	3301100182	NENW 28-129-101	KENNETH LUFF, INC. & HANOVER PLANNING CO.	JETT #1-28
WC	O-RR	9355-9357	13303	<u>5402</u>	3301100182	NENW 28-129-101	KENNETH LUFF, INC. & HANOVER PLANNING CO.	JETT #1-28
LS	O-RR	9232-9246	4505	<u>15431</u>	3301101059	NWSE 12-129-102	LUFF EXPLORATION COMPANY	ABRAHAMSON J-12H

Core Search & Viewer (Premium)

- Use the search functions to view a listing of cores and samples available.
- Can also access the cores and samples available from the Scout Ticket in Premium Services by well.
- To view photos of core available look for the "ViewCore" option under File No



Additional questions about what subscription services offer contact:

Email: subscriptions@nd.gov

Call: 701-328-8020