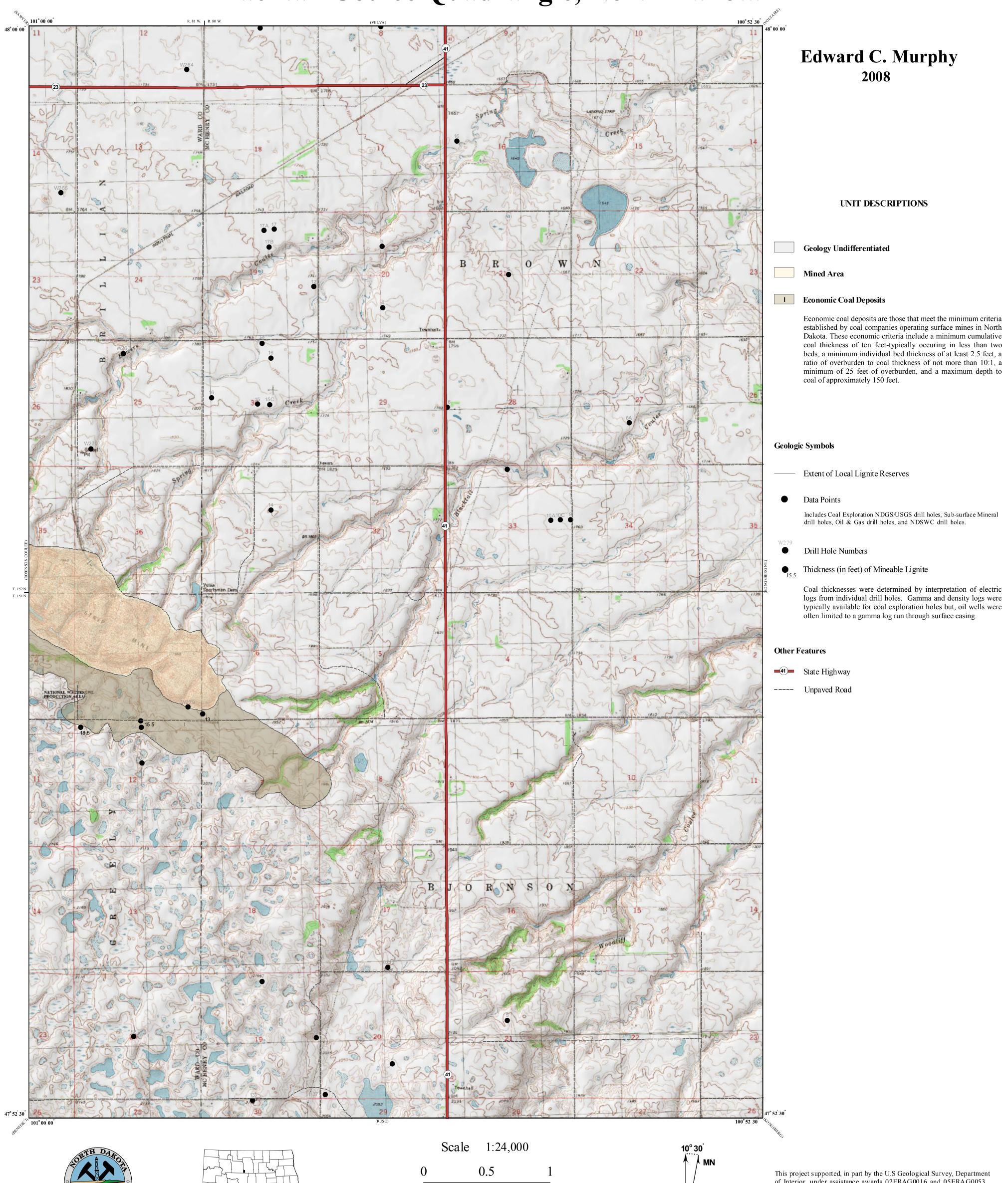
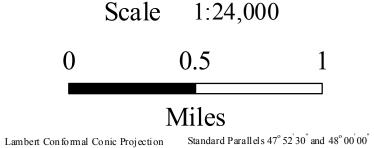
Lignite Reserves

Blacktail Coulee Quadrangle, North Dakota





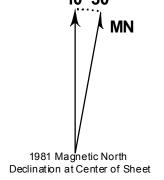




USGS 7.5 M inute Topographic Map Contour Interval 10 Feet

Road Layer Rectified to 2003 NAIP Digital Orthophoto

1927 North American Datum



of Interior, under assistance awards 02ERAG0016 and 05ERAG0053.