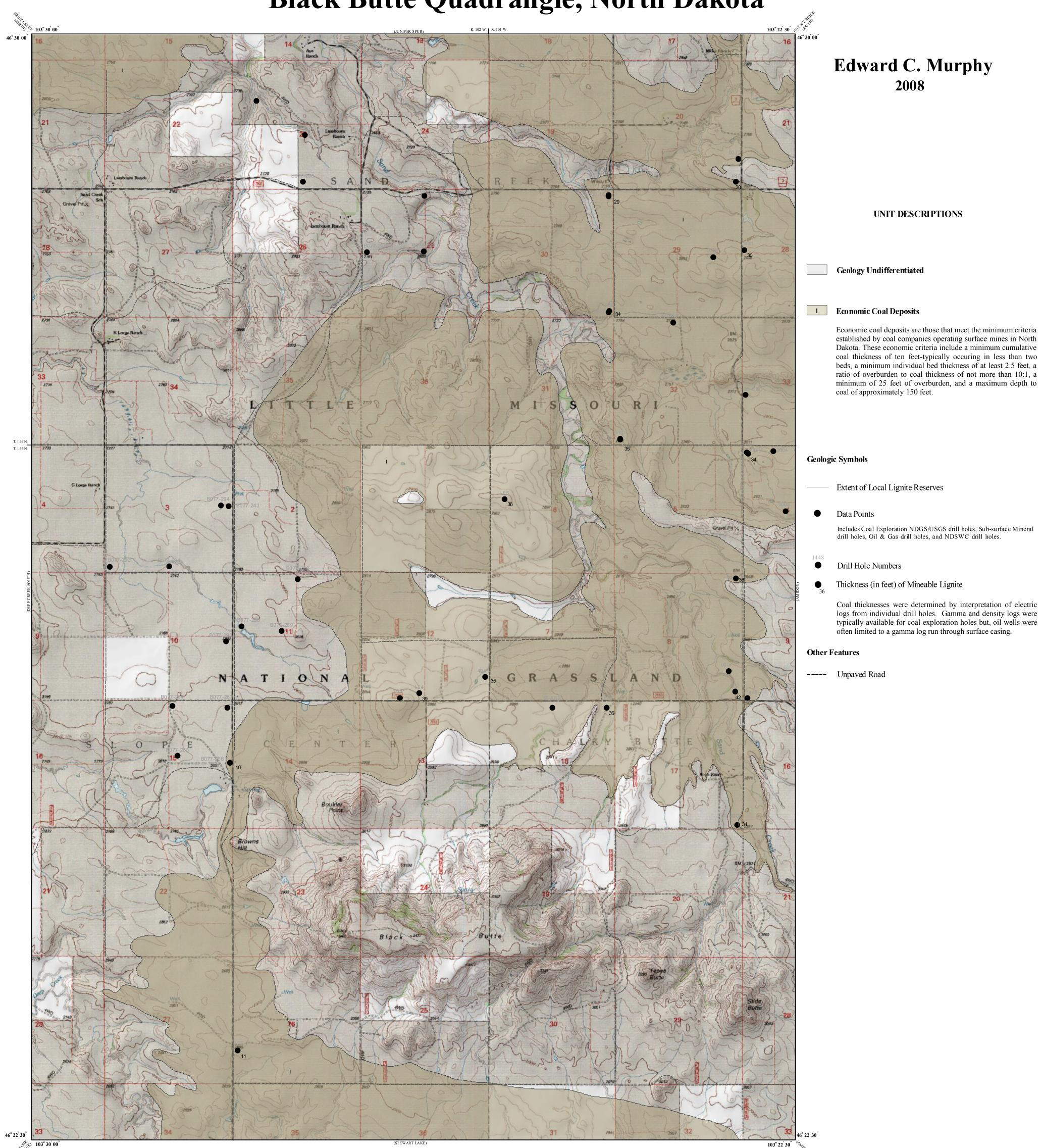
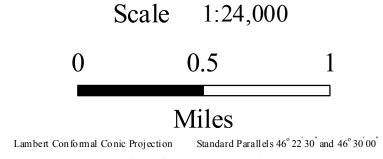
Lignite Reserves

Black Butte Quadrangle, North Dakota



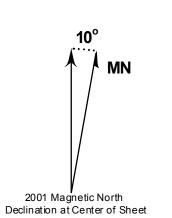






USGS 7.5 Minute Topographic Map Contour Interval 20 Feet

Road Layer Rectified to 2003 NAIP Digital Orthophoto



This project supported, in part by the U.S Geological Survey, Department of Interior, under assistance awards 02ERAG0016 and 05ERAG0053.